BEACH CONSTRUCTION DURING A PANDEMIC: THE 2020 MID-TOWN SHORE PROTECTION PROJECT IN THE TOWN OF PALM BEACH

Thomas P. Pierro, P.E., D.CE

Principal Engineer Coastal Protection Engineering Boca Raton, Florida 33431 tpierro@coastalprotectioneng.com

Robert Weber

Coastal Program Manager Town of Palm Beach, Public Works Department West Palm Beach, Florida 33401 <u>rweber@townofpalmbeach.com</u>

2020 FSBPA Annual Conference, Bonita Springs, Florida





Morjana Signorin, APTIM, Boca Raton, Florida

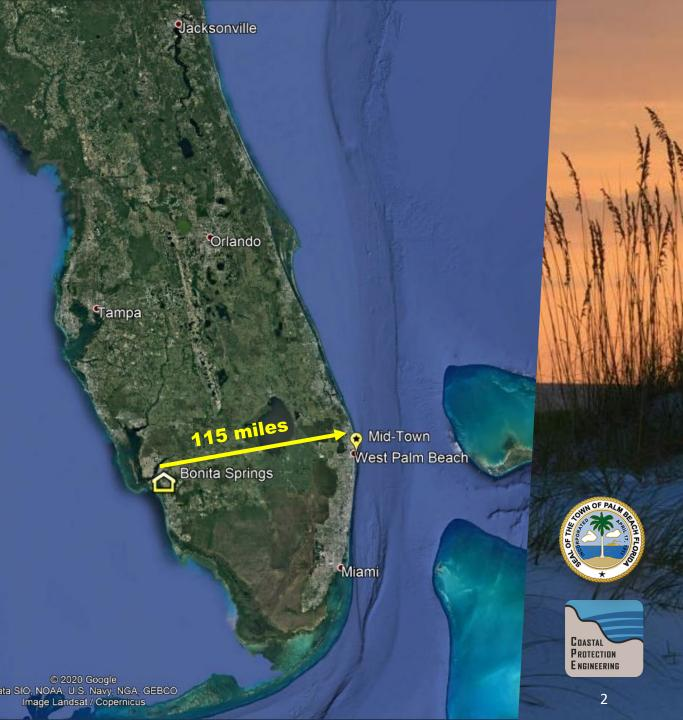




Town of Palm Beach, Florida


Tallahassee

- Municipality in Palm Beach County
- Palm Beach Island south of Lake
 Worth Inlet (Port of Palm Beach)
- 12.2-mile segment of critically eroded beach designated by FDEP
- Further protected with seawalls, bulkheads, revetments, and groins
- 8 Reaches established for planning and management by the Town



History and Fun Facts!


- 1870s pioneers settled as "Lake Worth"
- "Palm Beach" derives from the Providencia shipwreck in 1878
- Henry Flagler's "Paradise":
 - 1894 Royal Poinciana Hotel
 - ✤ 1896 Palm Beach Inn (The Breakers)
- Town incorporated on April 17, 1911
- Town Hall opened in 1925





ROTECTION

Port of Palm Beach Entrance, Cut in 1918





TOWN OF PALM BEACH COASTAL PROTECTION PROGRAM





REACH 4 CHILEAN AVENUE LOOKING SOUTH



A Brief History of the Coastal Protection Program

- Beach nourishment occurred in Palm Beach as far back as the 1940s
- The Lake Worth Inlet Sand Transfer Plant was built in the late 1950s
- The Town's modern coastal management program began in the 1980s

Town Council Actions:

- 1986 Adopted the Comprehensive Coastal Management Plan (CCMP)
- 1995 Created the original Shore Protection Board (SPB)
- 1998 & 1986 CCMP was updated as recommended by the SPB
- 2000 Approved a 10-year plan for Coastal Protection





Comprehensive Coastal Management Plan (CCMP)

- Identified coastal processes and features
- Defined Reaches for comprehensive planning
- Provides basis for program and funding
- Identified objectives and management actions
- Maintains focus on storm protection





EXECUTIVE SUMMARY



The Town of Palm Beach authorized the preparation of a Comprehensive Coastal Management Plan by adopting Resolution No. 19-85 on April 9, 1985. The purpose of the act was to authorize the preparation of a document that would outline a strategy to effectively manage the Town's shoreline and deal with erosion on a planned basis. This report presents the Plan developed on the basis of coastal processes, historical trends, environmental considerations, financial feasibility, and need.

Mid-Town Beach Management History

- 1984 Thanksgiving Day Storm causes widespread coastal impacts
- 1987 Mid-Town Seawall Revetment constructed as an emergency
- Late 1980s Permitting and Federal Funding Processing by USACE:



1987 - General Design Memorandum (GDM) Beach Erosion Control Project, Palm Beach County, Florida

1991 - GDM Addendum for Mid-Town Segment

Palm Beach County from Lake Worth Inlet to South Lake Worth Inlet, Florida, Shore Protection Project

• Early 1990s - Experimental PEP Reef at Mid-Town (instead of beach)



PEP Reef removed in 1995 following report by Dr. Dean



U.S. ARMY CORPS OF ENGINEERS PALM BEACH COUNTY SHORE PROTECTION PROJECT MID-TOWN SEGMENT





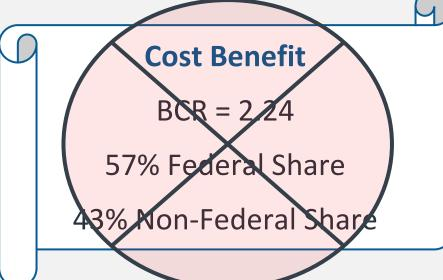


The Federal Shore Protection Project

- Authorized by Section 101 of the River and Harbor Act of July 3, 1958
- Lake Worth Inlet to South Lake Worth Inlet
- Mid-Town Segment with Town of Palm Beach as Local Sponsor

Recommend Plan (USACE, 1991 GDM Addendum):

- Protective beach along 1.5 miles
- 1,023,000 cy of nourishment
- 40 ft wide berm @ +9.0 ft NGVD
- 6-year renourishment interval







Town Council opted out of federal program in favor of local approach

Mid-Town Beach Nourishment Program





Town Constructed Nourishment Projects

• 1995 – First Mid-Town Beach Restoration Project:

Barton Ave to Hammon Ave with approximately 880,000 cubic yards
 PEP reef reconfigured as 11 groins in Mid-Town

• 2003 - Expanded Mid-Town Beach Nourishment Project:

Wells Rd to Banyan Rd with approximately 1.2 million cubic yards

• 2006 - Mid-Town Beach Nourishment Project:

El Mirasol to Banyan Rd with approximately 900,000 cubic yards


• 2014-2015 - Mid-Town Beach Nourishment:



Casa Bendita to Banyan Rd with approximately 875,000 cubic yards




Hurricane Irma – Sept 2017



Animation by the National Hurricane Center (NOAA/NHC) of Hurricane Irma approaching Key West on Sept. 10, 2017.

COASTAL

PROTECTION Engineering



"\$3.348 billion in recovery funds go toward reducing flood risk in Florida, Puerto Rico and U.S. Virgin Islands"

- USACE Supplemental funding announcement on July 5, 2018

- Public Law 115-123, the Bipartisan Budget Act of 2018
- Provides nearly \$17.4 billion to the Corps for disaster recovery
- The Jacksonville District received \$3.348 billion
- 13 studies and 19 construction projects to reduce risk in communities damaged by storm events



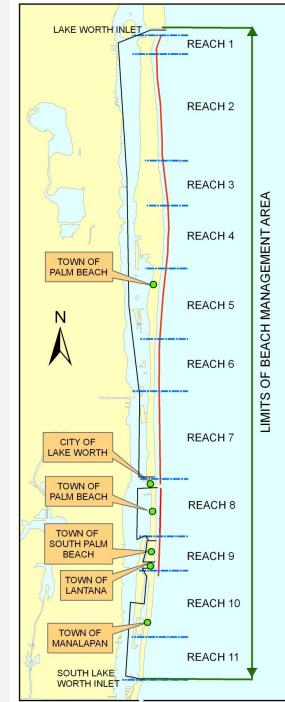
\$25 million for Palm Beach County (Mid-Town Segment)



State Regulatory Approval

Beach Management Agreement (BMA):

- Coordinated, long-term approval of qualifying coastal erosion control and inlet management activities
- Executed September 2013 at FSBPA by the Town of Palm Beach, Palm Beach County, FDEP, and FWC
- Mid-Town Beach Nourishment Project included for sand placement from offshore and upland sources
- Requires Individual Project Approval (IPA) per event
- IPA Permit Number: 0328802-010-BMA (March 2, 2020)




ENTALP

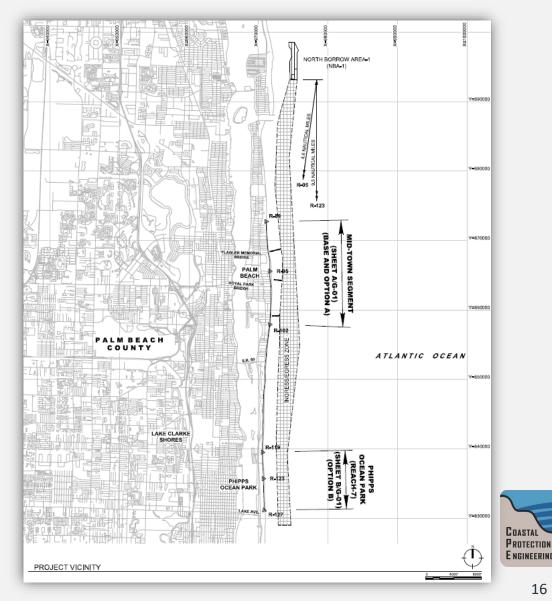




Construction Procurement and Award

- Contract procurement by USACE
- Mid-Town and Phipps (Reach 7)
- **Contract Award to Weeks Marine**













COASTAL PROTECTION ENGINEERING

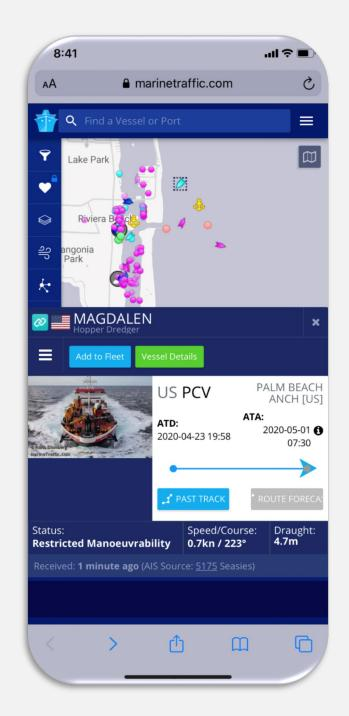
PARTNERING, ROLES, & RESPONSIBILITIES



WEEKS

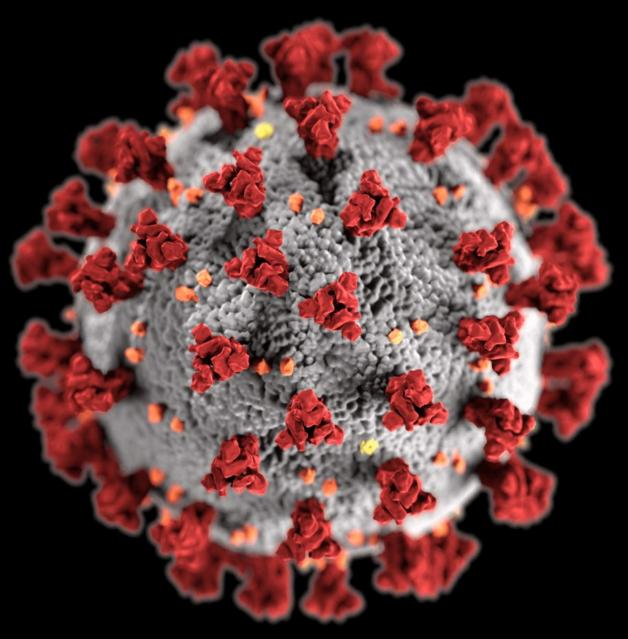
Construction Details

- Notice to Proceed for Mid-Town
- Phipps (Reach 7) not awarded
- Construction started March 16, 2020
- Multiple hopper dredges
- Borrow area on north side of inlet
- Screening required by contract
- On track for completion by May 1st










State of Emergency



- Town beaches closed March 17th
- Enforcement by Town Police
- Re-opened May 26th





Weeks Marine COVID-19 Response Plan (April 2020)

- Routine Health Screenings
- Covid-19 Screening Questionnaire
- Temperature Readings
- Employee Personal Belongings
- Precautionary Disinfection Methods
- Guidelines for Employees
- Site Procedures for Staff and Visitors





Construction Logistics

- **COVID-19 PPE & precautions**
- Delivery delays, vessel traffic
- Access, MOT, dual sublines
- Public information campaign



Safety is a Job

Requirement

Shore Protection Project (SPP) Mid-Town Segment and Phipps Ocean Park

Palm Beach County, Florida Weeks Marine Inc. Cranford, NJ

This project started Days since last lost time accident

Total lost time injuries





Submerged Line Landing

• Second line for northern project area









Material Screening

• On dredges and beach (inline extractor)



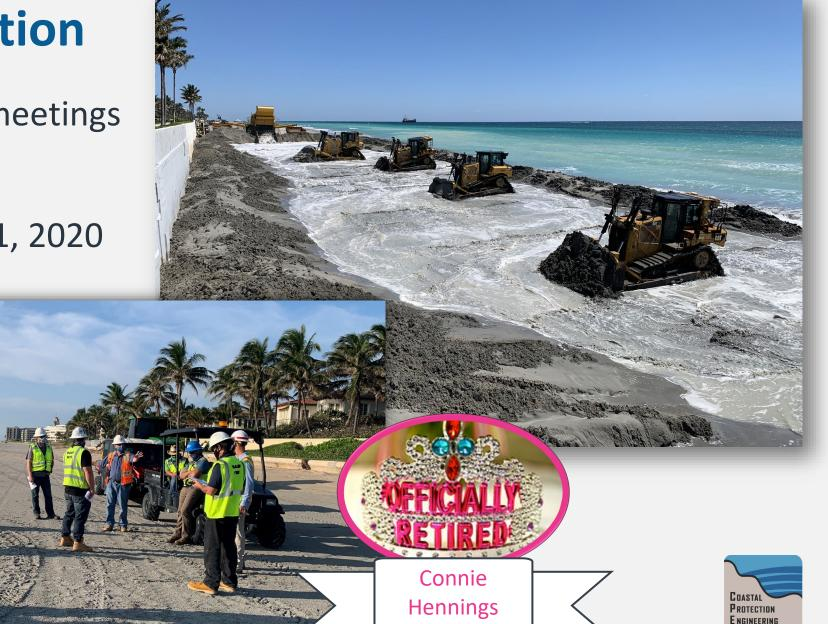




Project Coordination

- Contract required meetings
- Regulatory support
- Fill complete: May 1, 2020





PROJECT SUMMARY AND STATS


- 839,000 cy placed 2.8 miles 50.3% Federal Share*
- 8,000 cy screened
 \$22.9M*
 49.7% Non-Federal*

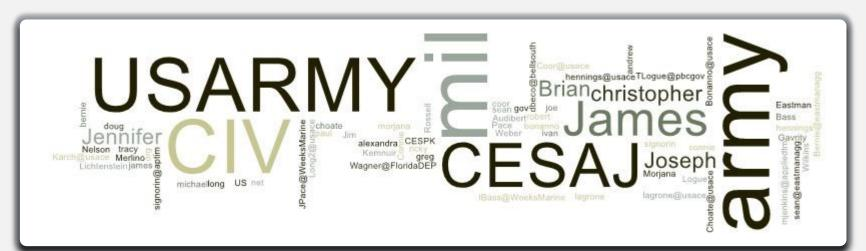


26

Closing Comments

- COVID-19 Pandemic
- Federal Authorization
- Regulatory Approvals
- Multiple Dredges
- Partnering with USACE









FLORIDA SHORE & BEACH PRESERVATION ASSOCIATION

A League of Cities and Counties on Beach and Coastal Issues



Special Thanks

- Town of Palm Beach, Palm Beach County, State of Florida
- U.S. Army Corps of Engineers, Weeks Marine, FRS
- **CPE:** Tara Brenner, Stacy Buck; **ATM:** Mike Jenkins
- APTIM: Morjana Signorin, Erica Carr-Betts, Doris Otero, Holly Berckenhoff

THANK YOU!

Contact Information:

Thomas P. Pierro, P.E., D.CE Principal Engineer Mobile: 561-756-2535 tpierro@coastalprotectioneng.com



