

#### BROKERING A BEACH MANAGEMENT PROGRAM IN ST. JOHNS COUNTY

FLORIDA SHORE & BEACH PRESERVATION ASSOCIATION 32<sup>ND</sup> NATIONAL CONFERENCE ON BEACH PRESERVATION TECHNOLOGY February 6, 2019





- Introductions
- Background
- Storm Impacts
- Project Overviews
  - Ongoing St. Augustine SPP and Summer Haven Efforts
  - South Ponte Vedra and Vilano Beaches
  - North Ponte Vedra Beach
- Hurdles
- Questions

# Background

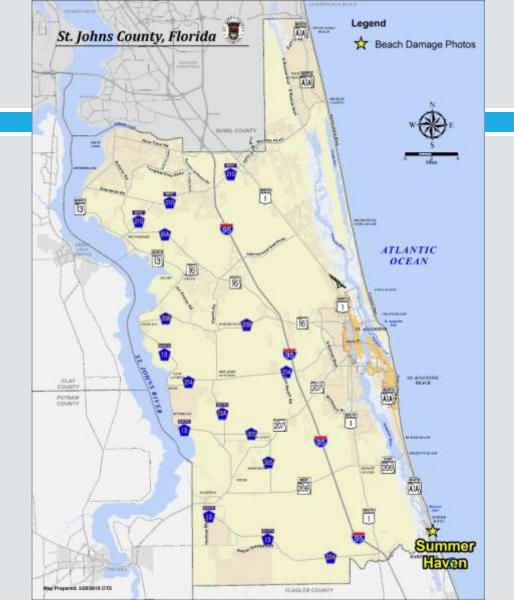


- St. Johns County manages 32 miles of beaches
- Historically, 4.5 miles needed County attention
- 2006 6 miles of critically eroded beaches (FDEP)
- 2012 8 miles of critically eroded beaches (FDEP)
- 2017 over 16 miles of critically eroded beaches (FDEP)
- Plus 8 miles of threatened beaches in Ponte Vedra
- Over 24 miles of beaches now need assistance

# Background



- The length of shoreline experiencing acute erosion increased by over five times in the past 20 years.
- Most new erosion north of the St. Augustine Inlet
- Eight mile hotspot in South Ponte Vedra and Vilano Beach
  - Erosional in the 1990s
  - 5cy/ft/yr (dry and wet beach) erosion in the 2000s
  - ~20cy/ft lost from dry beach in Matthew, Irma and January 2018 nor'easter

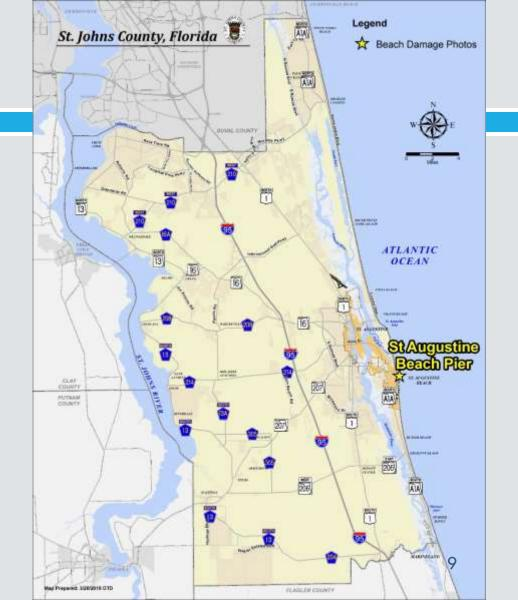














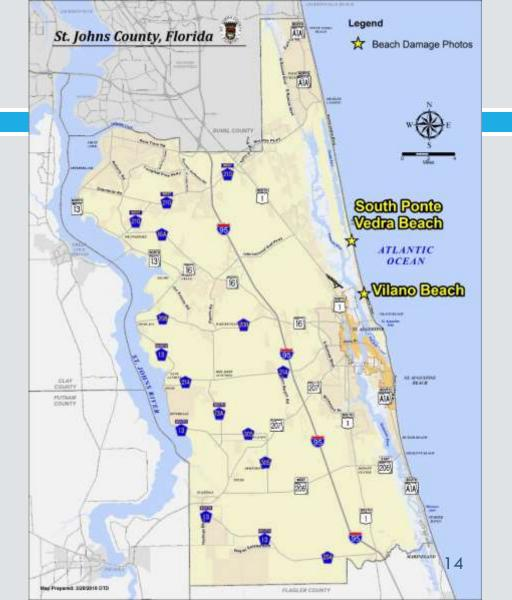





















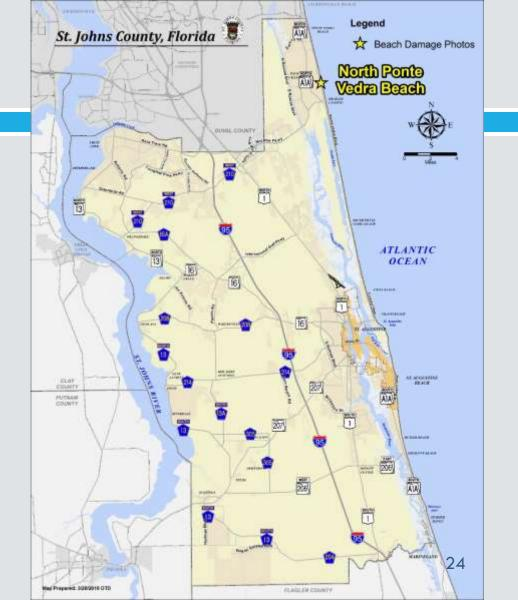


























#### **STRATEGIES AND HURDLES**

# **Ongoing Efforts**



- **St. Augustine Beach Shore Protection Project** 
  - **Only USACE SPP in the County**
  - **Established 2000, Initial construction 2002**
  - Successfully protected over two miles of beach
  - **80.5% federal cost share due to inlet mitigation component**
- **Summer Haven** 
  - **FIND and USACE dredge spoils deposited on the beach**
  - >2.7mcy of sand on 1.6 mile segment since 1992
  - Increasing vulnerability and loss of access
  - Reasonable efforts to maintain access and protection

# South Ponte Vedra/Vilano Projects



#### **Dune Restoration Project**

- Dune Restoration Only
- One-time project
- ~20 cubic yards of sand per linear foot
- **\$13.3M Cost estimate**
- **50% FDEP Hurricane** Matthew funding
- MSTU: 4.0 mils / 10 years
- Over \$4M funding gap
- Possible 12-year lifespan



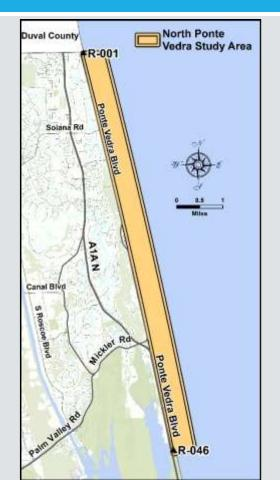
#### **USACE CSRM Project**

- Full Beach Restoration
- 50-year project
- 60' Berm extension and dune restoration
- \$26.5M Estimate Initial Event
- Low Federal cost share
- Increasing parking and access
- Eligible for FDEP funding
- MSTU: 0.5 mils / 50-years
- \$9-15M funding gap
- **Renourishments** ~every 12yrs

# North Ponte Vedra Beach

#### Phase I

- Project Development
- Community Engagement
- Preliminary Design
- Permitting
- Continue funding search
- MSTU: 0.6 mils / 2 years
- 18 24 months



#### Phase II

- Full Beach Restoration?
- Renourishment Schedule?
- **2.4mcy Sand lost since 1986**
- \$40M Estimate Initial Event
- Federal project?
- **FDEP funding?**
- MSTU?
- Unknown funding gap



### **FEMA Emergency Berms**




- **FEMA Project Worksheets for Category B Emergency Berms**
- Both Matthew and Irma
- Over \$30M for all areas ~\$4M County cost share
- **In FEMA Environmental and Historic Preservation review**
- **Timing of FEMA obligations critical to integrate with proposed projects**

### Hurdles to Consider



#### **<u>FUNDING</u>**

- **\$80** Million contemplated north of the inlet in the next 2-3 years
- FEMA Berms
- Municipal Service Taxing Units
- Discussions regarding Tourist Development Tax
- Complex Stakeholder Engagement
- New Reality of Vacation Rentals not Considered Public Access
- County Staffing and Decision Making
- Sand Sources
- Dynamic Coastal Environments



#### The "No Action" Alternative



### QUESTIONS