
Preparing for Sea Level Rise: Options for Purposeful Adaptation

John Schedel PhD, PE, PMP Commander, U.S. Navy Assistant Professor, U.S. Naval Academy

Navy Concerns about Sea Level Rise

- Naval bases are on the coast
- Naval bases are flooding more often
- Arctic's Northwest Passage is now open to ship traffic



The Roadmap

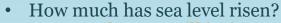
- How much has sea level risen?
- How much more will it rise?
- Is coastal flooding getting worse?
- Why does a little bit of sea level rise matter?
- What are my adaptation options?



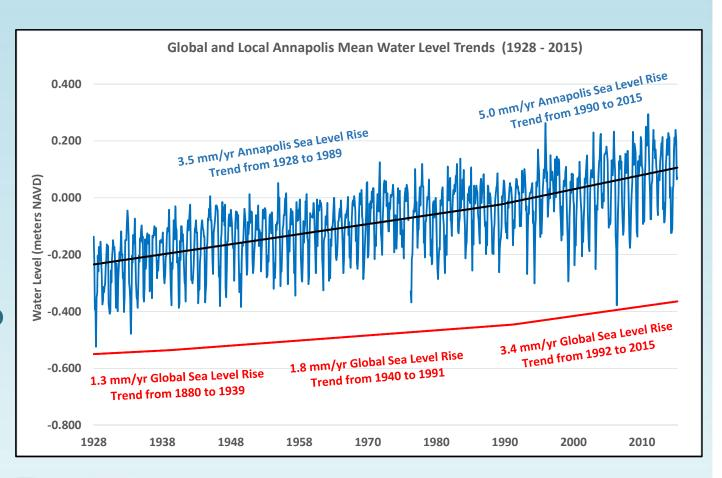
Source: UK DailyMail.com

How Much Has Sea Level Risen?

- Sca Level Misell!
- Global Sea
 Level Rise
 - 1.7 mm/yr since 1900
 - 3.4 mm/yr since 1992
- Local Sea
 Level Rise in
 Annapolis, MD
 - 3.6 mm/yr since 1928
 - 5.0 mm/yr since 1990



- How much more will it rise?
- Is coastal flooding getting worse?
- Why does a little bit of rise matter?
- What are my adaptation options?

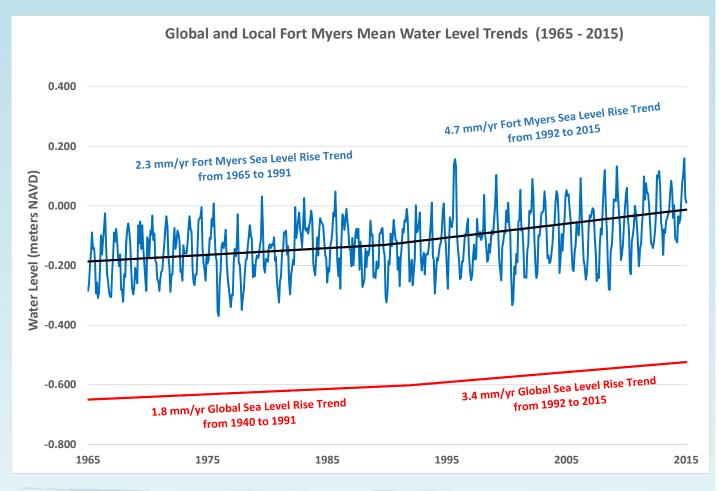


Sources: Adapted from National Climate Assessment (2014), Church & White (2011), NOAA tidesandcurrents.noaa.gov

How Much Has Sea Level Risen?

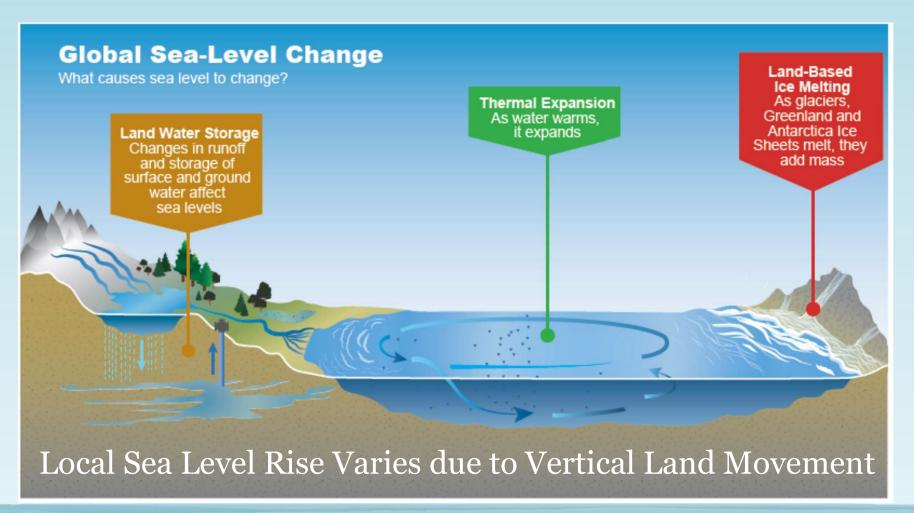
- Local Sea Level
 Rise across
 Florida also
 exceeds global
 trend
- 240 mm of Global Sea Level Rise Since 1880
- ≈1/3 in First 6 Decades
- ≈1/3 in Next 5 Decades
- ≈1/3 in Last 2.5 Decades

- How much has sea level risen?
- How much more will it rise?
- Is coastal flooding getting worse?
- Why does a little bit of rise matter?
- What are my adaptation options?



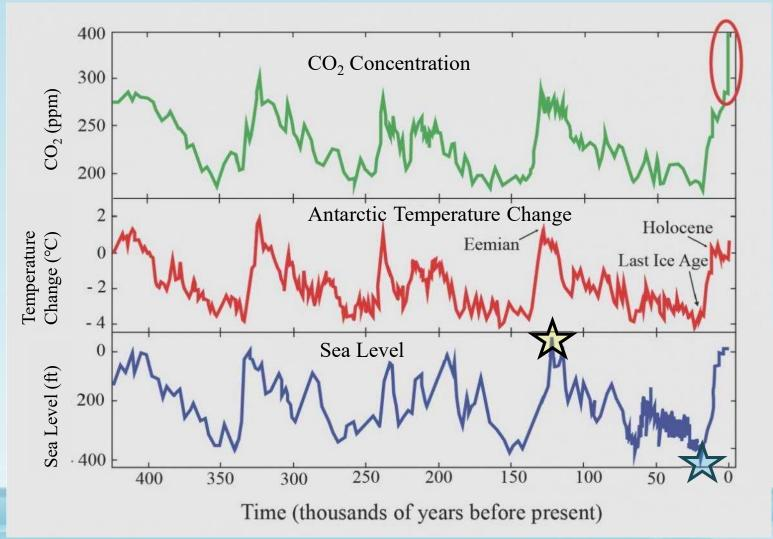
Sources: Adapted from National Climate Assessment (2014), Church & White (2011), NOAA tidesandcurrents.noaa.gov

- How much has sea level risen?
- How much more will it rise?
- Is coastal flooding getting worse?
- Why does a little bit of rise matter?
- What are my adaptation options?



Source: Hall et al. (2016), IPCC AR5 (2013)

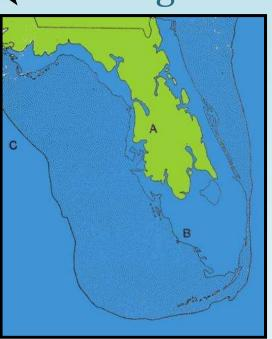
- How much has sea level risen?
- How much more will it rise?
- Is coastal flooding getting worse?
- Why does a little bit of rise matter?
- What are my adaptation options?



Source: Adapted from Hansen et al. (2008)

- How much has sea level risen?
- How much more will it rise?
- Is coastal flooding getting worse?
- Why does a little bit of rise matter?
- What are my adaptation options?

120,000 yrs ago 20 ft higher



18,000 yrs ago 420 ft lower

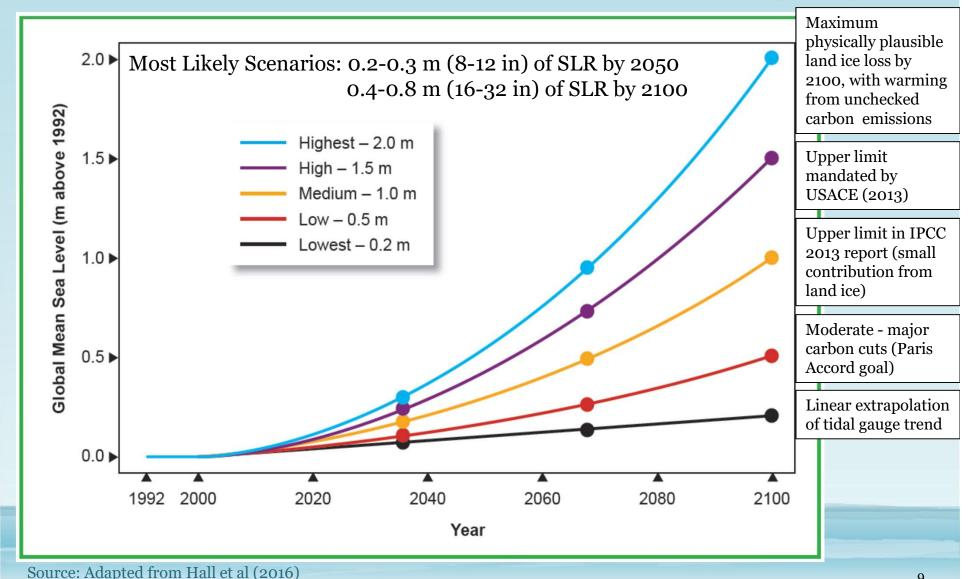


Today



Source: Adapted from Dr. Wanless presentation to Miami-Dade County Board of Commissioners (2008)

- How much has sea level risen?
- How much more will it rise?
- Is coastal flooding getting worse?
- Why does a little bit of rise matter?
- What are my adaptation options?



- How much has sea level risen?
- How much more will it rise?
- Is coastal flooding getting worse?
- Why does a little bit of rise matter?
- What are my adaptation options?



PBS **NEWSHOUR**

NATIONAL GEOGRAPHIC

Why the strongest storms are getting stronger

Hurricanes Have Doubled Due to Global Warming, Study Says





Megadisasters devastated America in 2017. And they're only going to get worse.

theguardian

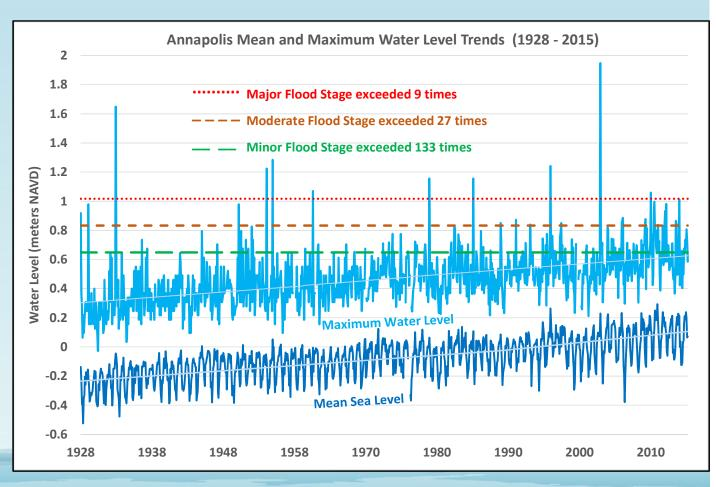
Extreme weather becoming more common, study says

Hell and high water: Floods are getting worse, failure to plan ahead is not an option



- How much has sea level risen?
- How much more will it rise?
- Is coastal flooding getting worse?
- Why does a little bit of rise matter?
- What are my adaptation options?

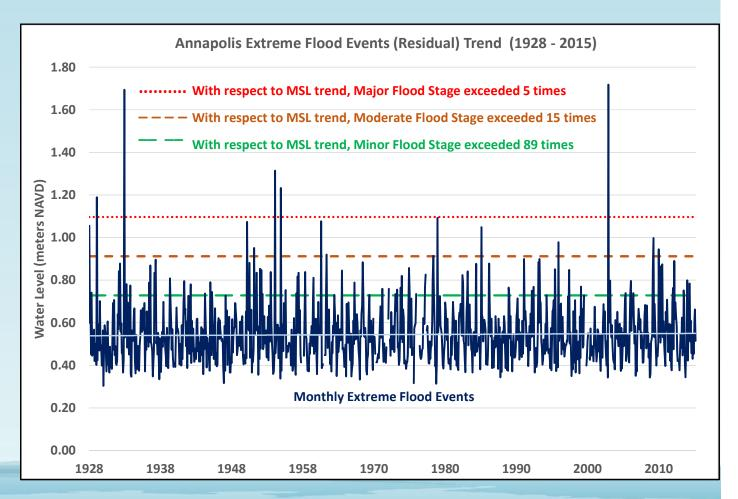
- Mean sea level for Annapolis:3.6 mm/yr
- Maximum trend for Annapolis: 3.7 mm/yr
- Note the increasing frequency of flood events



Sources: Adapted from NOAA tidesandcurrents.noaa.gov, National Weather Service, water.weather.gov

- How much has sea level risen?
- How much more will it rise?
- Is coastal flooding getting worse?
- Why does a little bit of rise matter?
- What are my adaptation options?

- Maximum minus mean
- Are flood events occurring more often or more severely?



Sources: Adapted from NOAA tidesandcurrents.noaa.gov, National Weather Service, water.weather.gov

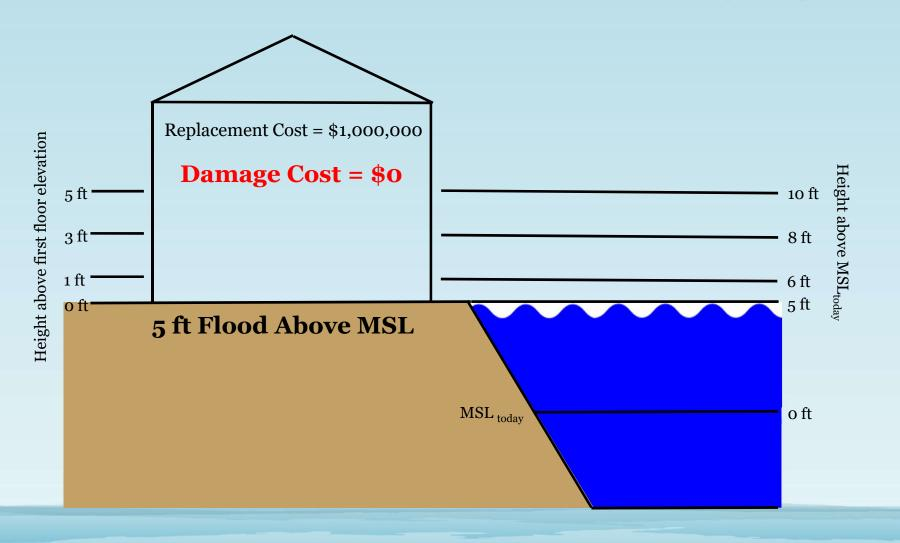
- How much has sea level risen?
- How much more will it rise?
- Is coastal flooding getting worse?
- Why does a little bit of rise matter?
- What are my adaptation options?
- Study of U.S. East Coast Locations
- Same Trend at All Sites

		Number	Maximum Water	Mean Water	Extreme Flood
	Water Level	of	Level	Level	Events
	Data	Months	Trend	Trend	Trend
Location	Date Range	with Data	(mm/yr)	(mm/yr)	(mm/yr)
Portland, ME	1912 - 2015	1202	2.3	1.8	0.5
Boston, MA	1921 - 2015	1116	3	2.8	0.2
Newport, RI	1930 - 2015	1008	2.5	2.7	-0.1
New London, CT	1938 - 2015	908	1.9	2.5	-0.5
The Battery, NY	1920 - 2015	1147	3.4	3.1	0.2
Sandy Hook, NJ	1932 - 2015	995	4.3	4.1	0.2
Atlantic City, NJ	1911 - 2015	1153	4.0	4.1	-0.2
Annapolis, MD	1928 - 2015	1020	3.7	3.5	0.1
Solomon's Island, MD	1937 - 2015	901	3.6	3.8	-0.2
Norfolk, VA	1927 - 2015	1057	4.4	4.6	-0.2
Charleston, SC	1903 - 2015	1143	3.5	3.2	0.3
Fernandina Beach, FL	1897 - 2015	1250	2.3	2.2	0.1
Key West, FL	1913 - 2015	1225	2.5	2.4	0.1

Source: Adapted from NOAA tidesandcurrents.noaa.gov

Why Does a Little Bit of Sea Level Rise Matter?

- How much has sea level risen?
- How much more will it rise?
- Is coastal flooding getting worse? Why does a little bit of rise matter?
- What are my adaptation options?



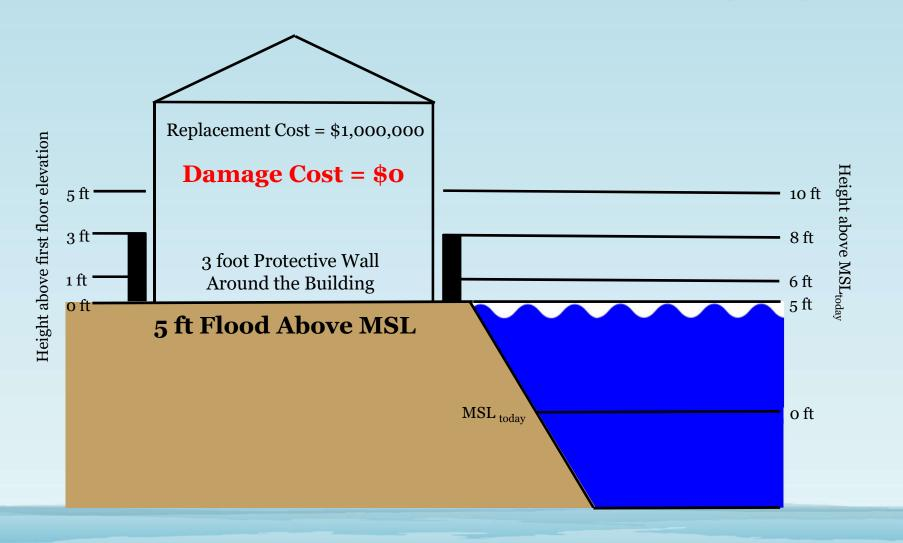
Why Does a Little Bit of Sea Level Rise Matter?

- How much has sea level risen?
- How much more will it rise?
- Is coastal flooding getting worse?
- Why does a little bit of rise matter?
- What are my adaptation options?



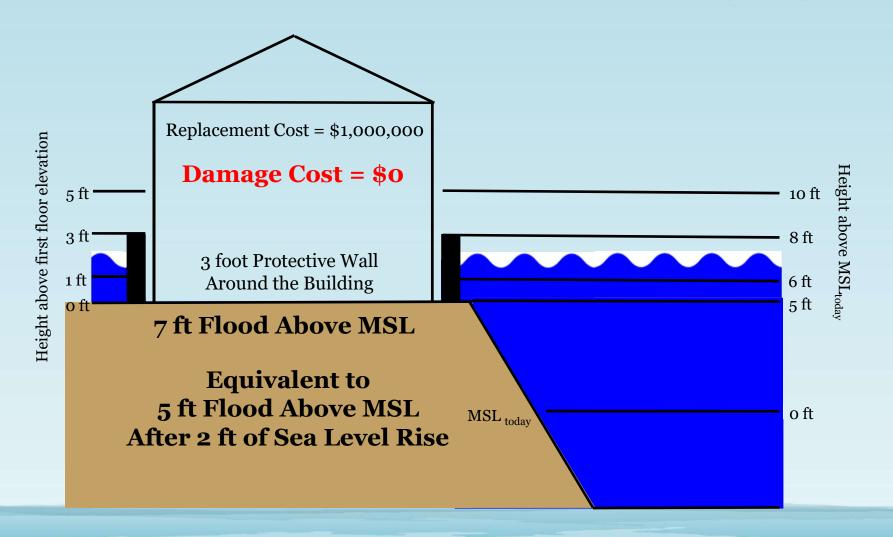
Why Does a Little Bit of Sea Level Rise Matter?

- How much has sea level risen?
- How much more will it rise?
- Is coastal flooding getting worse?
- Why does a little bit of rise matter?
- · What are my adaptation options?



Why Does a Little Bit of Sea Level Rise Matter?

- How much has sea level risen?
- How much more will it rise?
- Is coastal flooding getting worse?
- Why does a little bit of rise matter?
- · What are my adaptation options?



What Are My Adaptation Options?

- How much has sea level risen?
- How much more will it rise?
- Is coastal flooding getting worse?
- Why does a little bit of rise matter?
- What are my adaptation options?

- More flood events due to Global SLR
- Flood damage costs exceed budgeted costs
- Can you afford not to adapt?
- Adaptation often costs less over time than flood damage



Source: adaptationstories.com/2013/06/28/norfolk-rises-above-the-rising-tide/

Adaptation Options: Armor, Adapt, Abandon

- How much has sea level risen?
- How much more will it rise?
- Is coastal flooding getting worse?
- Why does a little bit of rise matter?
- What are my adaptation options?





Example of our "Armor:" Temporary door dams used at the U.S. Naval Academy as a flood preventive measure

Adaptation Options: Wet Floodproofing

First floor door

Ground

Subgrade basement

Openings

provided to let floodwaters enter

Furnace and other utilities relocated to living area or utility room addition

- How much has sea level risen?
- How much more will it rise?
- Is coastal flooding getting worse?
- Why does a little bit of rise matter?
- What are my adaptation options?



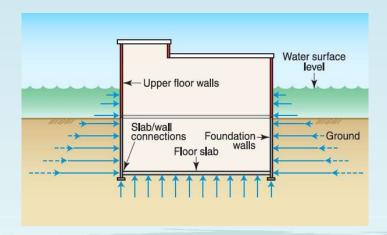






Adaptation Options: Dry Floodproofing





- How much has sea level risen?
- How much more will it rise?
- Is coastal flooding getting worse?
- Why does a little bit of rise matter?
- What are my adaptation options?





Sources: www.fema.gov www.resilientdesign.org/fundamentals-of-resilient-design-dry-floodproofing/ www.paragonstl.com/factors-consider-creating-flood-plan/ www.thewaterfrontexpo.com/stormprotection.htm

Adaptation Options: Barrier Systems

FLOODWALL IS REINFORCED AND ANCHORED TO WITHSTAND FLOOD LOAD

LEVEE IS COMPACTED FILL WITH 2:1 OR 3:1

SLOPE (FOR STABILITY)

SUMP PUMP REMOVES SEEPAGE BACKFLOW VALVE PREVENTS SEWER AND INTERNAL DRAINAGE

- How much has sea level risen?
- How much more will it rise?
- Is coastal flooding getting worse?
- Why does a little bit of rise matter?
- What are my adaptation options?









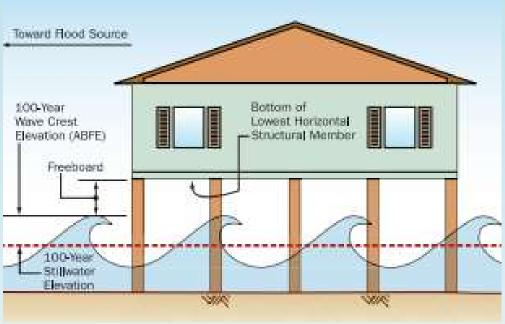
Sources: www.fema.gov

floodbreak.com/about/success-stories/success-story-kensington-gate-great-neck-ny www.floodcontrolinternational.com/PRODUCTS/FLOOD-BARRIERS/glass-barriers.html www.reddit.com/r/videos/comments/4nh8uo/texas_man_uses_aquadam_to_protect_home_from/

Adaptation Options: Elevation

Toward Flood Source

- How much has sea level risen?
- How much more will it rise?
- Is coastal flooding getting worse?
- Why does a little bit of rise matter?
- What are my adaptation options?







Adaptation Options: Relocation



- How much has sea level risen?
- How much more will it rise?
- Is coastal flooding getting worse? Why does a little bit of rise matter? What are my adaptation options?





Large Scale Adaptation: Community

- How much has sea level risen?
- How much more will it rise?
- Is coastal flooding getting worse?
- Why does a little bit of rise matter?
- What are my adaptation options?



Sources: stormwater.wef.org/2014/03/first-full-scale-water-square-opens-rotterdam, www.waterworld.com/articles/wwi/print/volume-25/issue-5/editorial-focus/rainwater-harvesting/rotterdam-the-water-city-of-the-future.html

Large Scale Adaptation: Region

- How much has sea level risen?
- How much more will it rise?
- Is coastal flooding getting worse? Why does a little bit of rise matter? What are my adaptation options?





What Can I Do Now?

- Sea level rise is felt by the Navy worldwide
- It's also felt by homeowners and businesses in Florida
- What can you do to protect your critical assets?





Sources: wfla.com/2016/06/06/tropical-storm-colin-brings-flooding-to-st-pete-beach-pass-a-grille, www.tampabay.com/news/humaninterest/anger-frustration-spill-over-at-flood-insurance-meeting-in-pasco/2157669

What Can I Do Now?

- Be informed about sea level rise and tell others
- Learn from other region's experiences
- Look for your vulnerabilities
- Take action, as needed, to Armor, Adapt or Abandon





Sources: wfla.com/2016/08/31/tracking-tropical-depression-9-hillsborough-county, www.nbcnews.com/slideshow/florida-surveys-damage-after-hermine-n642066

Questions?

John Schedel
PhD, PE, PMP
Commander, U.S. Navy
Mechanical Engineering Dept, U.S. Naval Academy

john.r.schedel@gmail.com www.linkedin.com/in/johnschedel/ www.coastalsolutions.org

References

2006 U.S. Army Corps of Engineers. "Depth-Damage Relationships for Structures, Contents and Vehicles and Content-To-Structure Value Ratios (CSVR) in Support of the Donaldsville to the Gulf, Louisiana Feasibility Study." www.mvn.usace.army.mil/Portals/56/docs/PD/Donaldsv-Gulf.pdf

2007 Stroeve et al. "Arctic sea ice decline: Faster than forecast." Geophys. Res. Lett., 34, L09501. onlinelibrary.wiley.com/doi/10.1029/2007GL029703/full

2008 Hansen et al. "Target atmospheric CO2: Where should humanity aim?" Open Atmos. Sci. J., 2, 217-231. pubs.giss.nasa.gov/abs/ha00410c.html

2008 Wanless, H. "Statement on Sea Level in the Coming Century" presentation. www.miamidade.gov/environment/library/brochures/08-04-22-statement-on-sealevel.pdf

2013 IPCC 5th Assessment Report. www.ipcc.ch/report/ar5/wg1

2014 National Climate Assessment. nca2014.globalchange.gov

2016 Hall et al. Regional Sea Level Scenarios for Coastal Risk Management. U.S. Department of Defense. www.serdp-estcp.org/News-and-Events/News-Announcements/Program-News/DoD-Report-on-Regional-Sea-Level-Scenarios