

DARKER BEACHES AND BRIGHTER MINDS USING HOT SPOT ANALYSES TO MONITOR LIGHTING COMPLIANCE AND SPARK CHANGE IN PALM BEACH COUNTY, FL

Teal Kawana, Colette (Biondi) McEntee, Matt Mitchell, Emma Rimmer

Palm Beach County Department of Environmental Resources Management 2300 N Jog Rd., West Palm Beach, FL 33441 561-681-3852 tkawana@pbcgov.org



PALM BEACH COUNTY

PBC Population 2021 1.498 million (3rd in the state)

Miles of Coastline ~46

2021 Total Number of Sea Turtle Crawls (Nests + FC) 78,336

Crawls per mile ~1,734 That's a crawl every 3 feet!







Palm Beach County Dept. Environmental Resources Management

SEA TURTLE PROTECTION PALM BEACH COUNTY

- Unified Land Development Code, Article 14, Chapter A. - Sea Turtle Protection and Sand Preservation (ULDC 14.A)
- Sets restrictions on coastal lighting activity to protect sea turtle nesting habitat
- Established in 1987
- Amended in 2009, 2011
- Lighting Plan Applications, Obstructions, Sand Preservation



ARTICLE 14

ENVIRONMENTAL STANDARDS

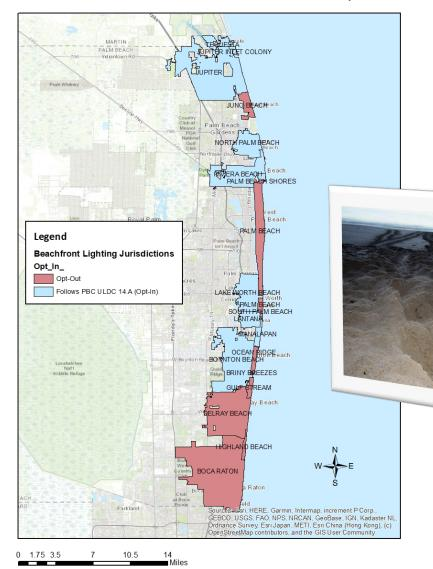
CHAPTER A	SEA TURTLE PROTECTION AND SAND PRESERVATION			
Section 1	Purpose and Intent			
Section 2	Definitions7			
Section 3	STPZ/STPO – Sea Turtle Protection Ordinance7			
Section 4	Applicability7			
Section 5	Authority7			
Section 6	Jurisdiction7			
Section 7	De Minimis			
Section 8	Sea Turtle Protection Lighting Plan8			
Section 9	Criteria for STLP Approval9			
2. Us	e of Window Treatments at Multifamily Residential Properties9			
Section 10	Inspection Required			
Section 11	Standards for Existing Beachfront Lighting10			
A. Existin	g Beachfront Lighting			
	ment to Essential Lighting			
	Reduction of Indirect Lighting on the Beach			
	E. Use of Window Treatments			
F. Special Lighting Restrictions during the Nesting Season				
	mended Corrective Action			



ULDC 14.A JURISDICTION

- Municipalities within PBC have option to Opt-in or Opt-out of ULDC 14.A
- Opt-in municipalities are monitored and enforced by PBC ERM
- Opt-out municipalities responsible for enforcing an "equally or more stringent" ordinance of their own
- ULDC 14.A. establishes a Sea Turtle Protection Zone (STPZ) of 600 feet from Mean High Water (MHW)

Sea Turtle Protection Jurisdiction Map





PBC ERM DUTIES



- TASK 1 Conduct nighttime lighting surveys
- TASK 2 Assess compliance (nonapproved interior/exterior lights visible from the beach w/in 600 feet)
- TASK 3 Conduct a minimum of 3 lighting surveys
- TASK 4 Issue notices of noncompliance
- TASK 5 Meet performance standards, achieve 95% compliance rate











DARKER BEACHES AND BRIGHTER MINDS

- Observed Low to High Compliance rate from 1st to 3rd survey when correspondence was involved
- >300 parcels, millions of coastal residents/visitors each year
- Determine high priority areas





SPARK A CHANGE!

- Create a rubric for scoring properties
- Evaluate properties, assign scores
- Input property scores into GIS map layer
- Focus efforts on hot spots
 - High to low priority areas
 - High scored properties

	Municipality	Property Address	PARID	S1_2022	<mark>52_2022</mark>	53_2022
	TEQUESTA	Beach Rd	00434030010001891	0	0	0
	TEQUESTA	400 Beach Rd	6043403204	8	2	2
	TEQUESTA	350 Beach Rd	6043403012	4	2	2
	TEQUESTA	300 Beach Rd	6043403010	8	3	2
	TEQUESTA	250 Beach Rd	6043403112	6	0	0
	TEQUESTA	200 Beach Rd	6043403201	4	5	2
	TEQUESTA	100 Beach Rd	6043403202	8	6	3
	JUPITER INLET COLONY	10cean Dr	32434031010000010	2	0	2
	JUPITER INLET COLONY	2 Ocean Dr	32434031010000020	2	0	0
	JUPITER INLET COLONY	3 Ocean Dr	32434031010000030	0	0	4
	JUPITER INLET COLONY	5 Ocean Dr	32434031010000050	2	4	2
	JUPITER INLET COLONY	6 Ocean Dr	32434031010000060	2	0	0
	JUPITER INLET COLONY	7 Ocean Dr	32434031010000070	4	0	0
	JUPITER INLET COLONY	8 Ocean Dr	32434031010000080	2	0	0
	JUPITER INLET COLONY	9 Ocean Dr	32434031010000090	2	0	0
	JUPITER INLET COLONY	10 Ocean Dr	32434031010000100	0	0	0
	JUPITER INLET COLONY	11 Ocean Dr	32434031010000111	0	0	0
1	JUPITER INLET COLONY	12 Ocean Dr	32434031010000112	0	0	0
	JUPITER INLET COLONY	13 Ocean Dr	32434031010000130	0	0	2
	JUPITER INLET COLONY	14 Ocean Dr	32434031010000140	6	2	2
	JUPITER INLET COLONY	15 Ocean Dr	32434031010000150	2	0	0
	JUPITER INLET COLONY	16 Ocean Dr	32434031010000160	5	4	0
	JUPITER INLET COLONY	17 Ocean Dr	32434031010000170	0	0	0
	JUPITER INLET COLONY	18 Ocean Dr	32434031010000180	2	0	0
	JUPITER INLET COLONY	19 Ocean Dr	32434031010000190	0	0	0
	JUPITER INLET COLONY	20 Ocean Dr	32434031010000200	0	0	0
	JUPITER INLET COLONY	210cean Dr	32434031010000210	6	5	0
	JUPITER INLET COLONY	22 Ocean Dr	32434031010000220	0	0	0
	JUPITER INLET COLONY	23 Ocean Dr	32434031010000230	0	0	0
	JUPITER INLET COLONY	24 Ocean Dr	32434031010000240	4	0	0
	JUPITER INLET COLONY	2410cean Dr	32434031100002410	6	2	2
	JUPITER INLET COLONY	244 Ocean Dr	32434031100002440	2	0	2
	JUPITER	19075 DuBois Rd	00434030010002061	0	0	0
	JUPITER	1375 Jupiter Beach Rd	00434030010002062	3	0	0
	JUPITER	2010cean Trail Way	30434105000030020	2	2	0
	JUPITER	400 Ocean Trail Way	3043410514	6	4	4
	JUPITER	300 Ocean Trail Way	3043410512	6	4	4
	JUPITER	200 Ocean Trail Way	3043410506	2	2	2
	JUPITER	100 Ocean Trail Way	3043410509	2	2	2

Non-Compliance Ranking

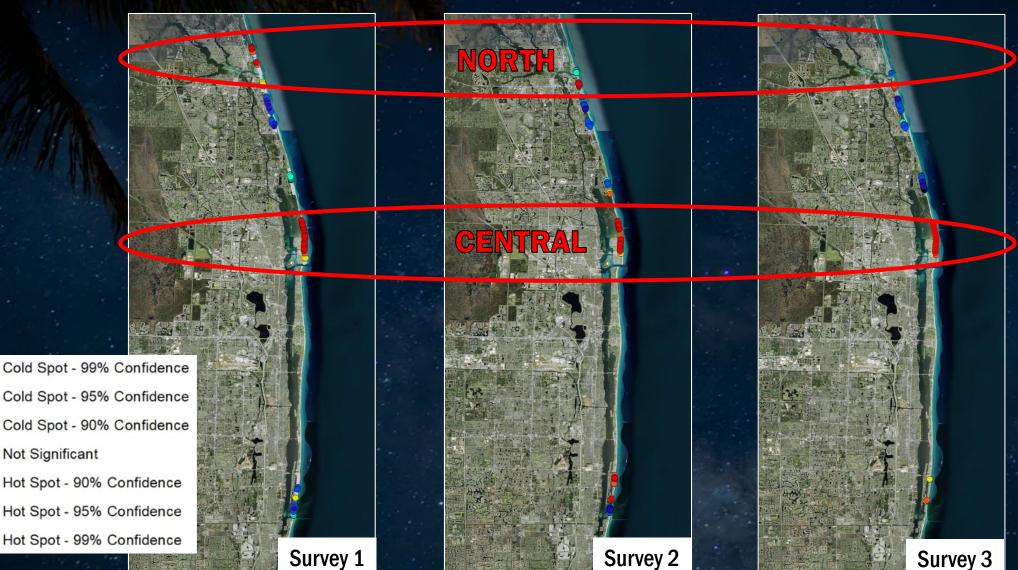
2/2/2023

0	Compliant with Palm Beach County ULDC Article 14.A
1	Adjustments made to 2
2	Interior lighting, or a minor issue
3	Adjustments made to 4
4	2 Distinct non-compliant fixtures/issues, or direct source of bright lighting likely to cause disorientations
5	Adjustments made to 6 or an addition to 4
6	3 Distinct non-compliant fixtures/issues
7	Adjustments made to 8
8	4 – 6 Distinct non-compliant fixtures/issues
9	Adjustments made to 10
10	6+ Distinct non-compliant fixtures/issues



2022 FULL COUNTY HOT SPOT ANALYSIS





Palm Beach County Dept. Environmental Resources Management


2/2/2023

NORTH COUNTY

BEACH MORPHOLOGY Ongoing dune restoration County Park Inlet, wider beach

INFRASTRUCTURE Small multi-family condos < 10 stories Single family homes

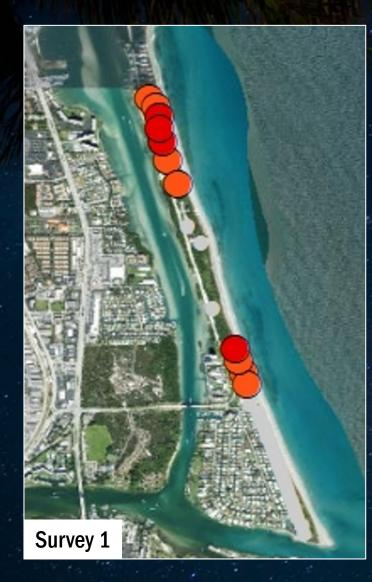
POPULATION DYNAMICS Moderately populated Seasonal residency



Palm Beach County Dept. Environmental Resources Management

2022 HOT SPOT - NORTH COUNTY









CENTRAL COUNTY



BEACH MORPHOLOGY

Ongoing dune restoration Wide center, offshore hardbottom, and rocks on beach Inlet, sand transfer plant, easternmost point in FL

<u>INFRASTRUCTURE</u> Multi-family, multi-unit Commercial (hotels/time-shares) Multi-story, most > 15 stories

> POPULATION DYNAMICS Very Dense Transient





Palm Beach County Dept. Environmental Resources Management

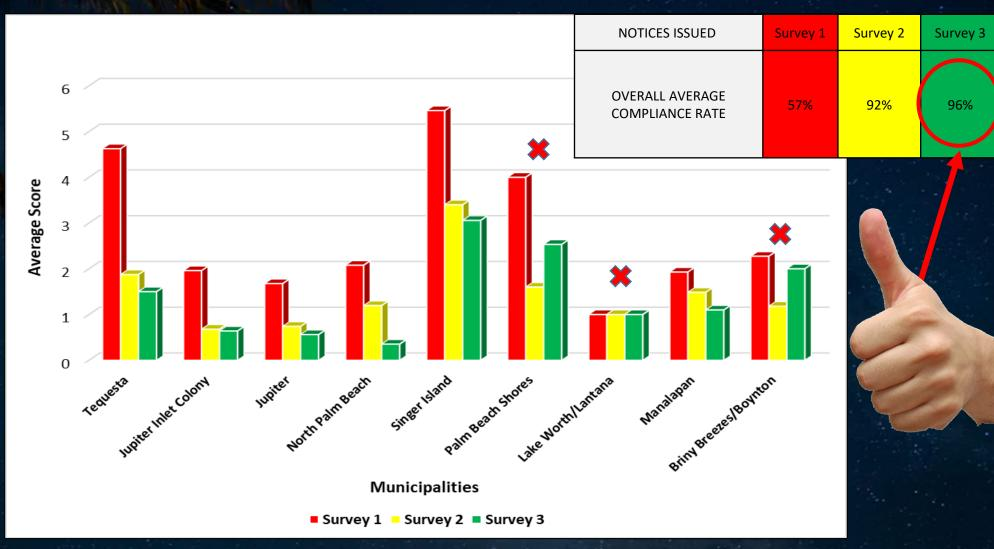
2022 HOT SPOT – CENTRAL COUNTY





2022 AVERAGE COMPLIANCE SCORES AT ALL MUNICIPALITIES FOR EACH SURVEY





Palm Beach County Dept. Environmental Resources Management

2/2/2023




SPARK CHANGE

Assess priority areas, connect people with the resource.

Build a connection with one another and create a community.

Create a community, and change begins to happen.





For most of the wild things on earth, the future must depend on the conscience of mankind.

- Archie Carr —

AZQUOTES

Thank you, I wish you DARK SKIES!



Palm Beach County Dept. Environmental Resources Management



Kawana 17

Any Questions?

Thank you!

FSBPA Committee Palm Beach County Colette McEntee, ERM Emma Rimmer, Earthjustice (formerly ERM) TJ Steinhoff, ERM Matt Mitchell, ERM Julie Bishop, formerly ERM Mike Stahl, ERM Deb Drum, ERM

Contact:

Teal Kawana, Environmental Analyst Palm Beach County Department of Environmental Resources Management tkawana@pbcgov.org 561-681-3852 www.pbcgov.org