Sharing Collier County's Successful Strategies in Implementing Truck Haul Beach Nourishment Projects & Immediate Post-Hurricane Ian Observations of the Newly Construction Project Areas

Tara Brenner, P.G., P.E Senior Coastal Engineer Coastal Protection Engineering Mobile: 631-896-9137 TBrenner@coastalprotectioneng.com Andrew Miller, P.E.

Coastal Zone Management Section Manager Collier County Direct: 239-252-2922 Andrew.Miller@colliercountyfl.gov





FSBPA Technical Conference February 1-3, 2023 Fort Myers, FL

2021-22 COLLIER COUNTY NOURISHMENT

- Renourishment of 3 reaches using truck hauling methods
 - Naples
 - Vanderbilt
 - Pelican Bay
- November 1, 2021 to January 24, 2022
- 55 active truck hauling days
- 232,005 tons (~154,670 cubic yards) of high-quality beach sand delivered
- Stewart Materials' Immokalee Sand Mine, ~ 50 miles from the project site

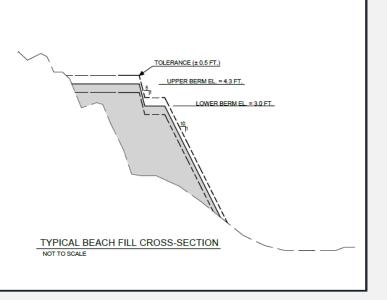


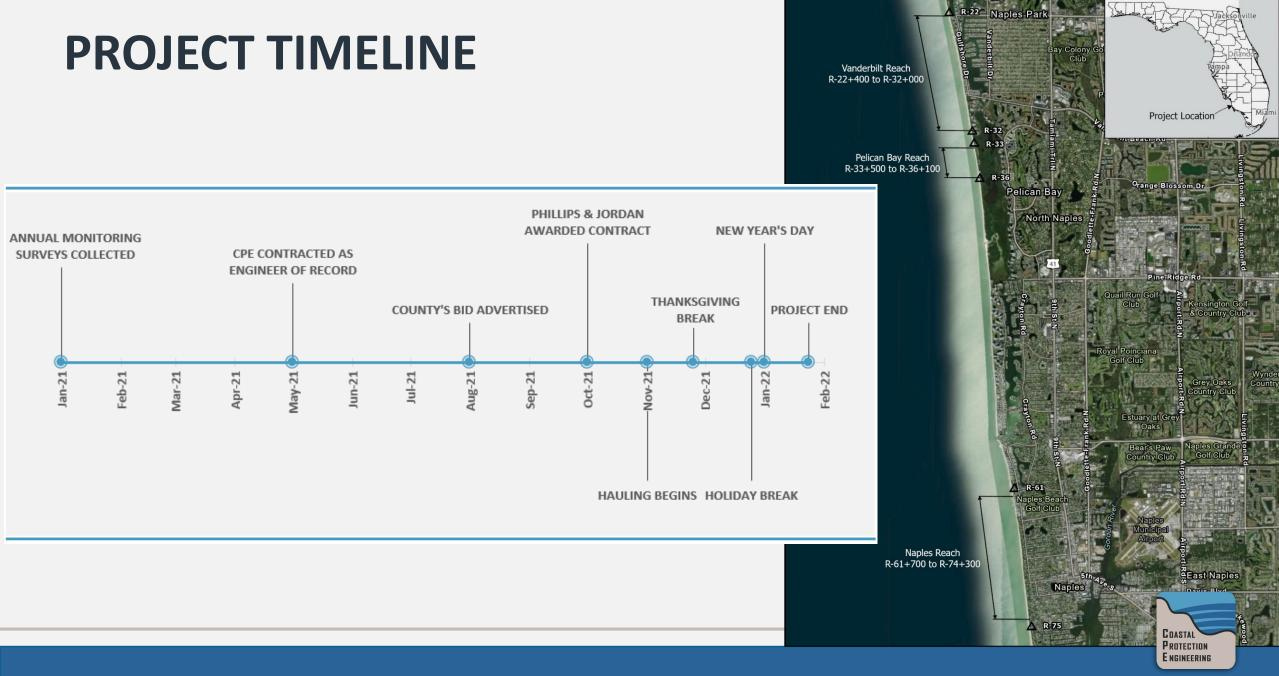


Vanderbilt Beach Image Source: Phillips & Jordan, Aero Photo

2021-22 COLLIER COUNTY NOURISHMENT

| Beach Width Changes Pre-Construction (September 2021) to Post-Construction (January 2022) | | | | |
|--|----------------------------|---------------------------|--|--|
| Profiles | Effective Distance (ft) | MHW (0.33' Elev.) (ft) | Upper Berm Crest (4.3' Elev.) (ft) | Lower Berm Crest (3.0' Elev.) (ft) |
| Vanderbilt Reach R-22+400 to R-32+000 | 9,831 | 24.3 | 12.7 | 22.9 |
| Pelican Bay Reach R-33+500 to R-36+100 | 2,635 | 13.2 | 8.1 | 10.4 |
| Naples Reach R-61+700 to R-74+300 | 10,618 | 21.3 | 23.6 | 19.5 |





- Since 2013, Collier County has implemented several large truck haul renourishment projects
- Through this experience, truck haul specific strategies have been developed





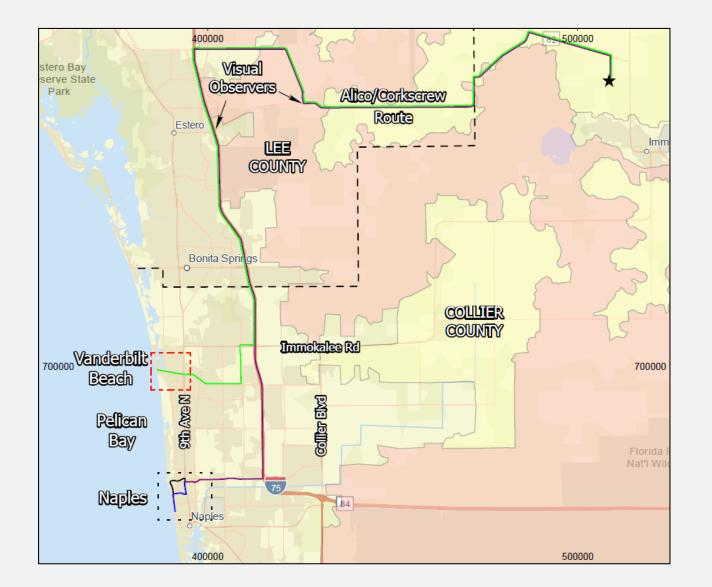
 Physical monitoring adjusted from summer to winter season





2. Direct sand purchase contract





3. Truck routes established





4. Proactive coordination and involvement with Naples Police and the public







5. Construction accesses in each reach









6. Onsite ticket tracking








 7. Engineering efficiencies and detailed oversite through management of construction surveys





8. Working with the public during construction





COASTAL


Geographic Data Specialists

SUCCESSFUL TRUCK HAUL STRATEGIES

9. Selection of project team members with specific beach renourishment truck hauling experience








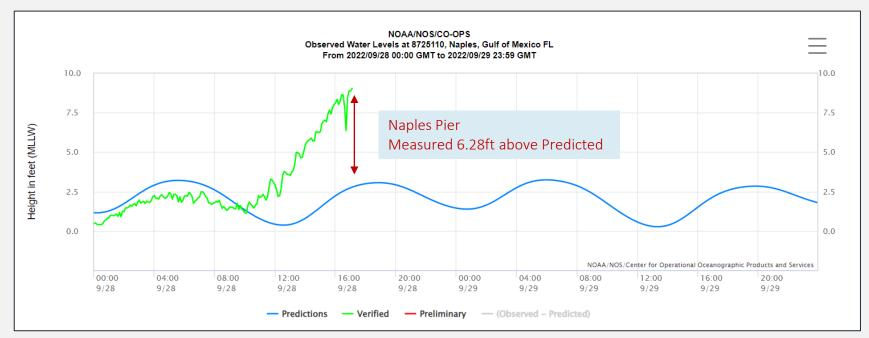
Vanderbilt Beach before and after placement Source: Phillips & Jordan, Aero Photo Naples Pier before and after placement Source: Phillips & Jordan, Aero Photo

HURRICANE IAN

- With this project in place, the County was looking forward to a few quiet coastal construction years
- Then Hurricane Ian hit north of Collier in Lee County on September 28, 2022
- The beach and dune system was overtaken
- Immediate post-storm site visit observations revealed damages varied by reach
- Impacts further analyzed by the County & APTIM using this project's post-construction surveys to represent pre-storm conditions







Naples Water Levels September 2021









Vanderbilt Beach November 2021



Vanderbilt Beach October 2022 Post-Ian







Vanderbilt Beach Resort October 4, 2022 Post-Ian















October 4, 2022, 6 Days Post-Ian

Immediately Post-Ian

IMMEDIATE POST-STORM OBSERVATIONS

- High surge water levels measured
- Significant damage to beach structures:
 Naples Pier, Lowdermilk Park, Vanderbilt Beach access, coastal residences
- Dune sand and vegetation greatly impacted
- Beach berm lowered
- Impacts more severe north of Doctors Pass
- Widespread debris on beach



Questions?





Contact Information:

Tara Brenner, P.G., P.E Senior Coastal Engineer Coastal Protection Engineering Mobile: 631-896-9137 TBrenner@coastalprotectioneng.com

Andrew Miller, P.E. Coastal Zone Management Section Manager Collier County Direct: 239-252-2922 Andrew.Miller@colliercountyfl.gov

ENJOY FORT MYERS!





D C DASTAL RECTION Engineering