



DEC 2018
Photos from the Air

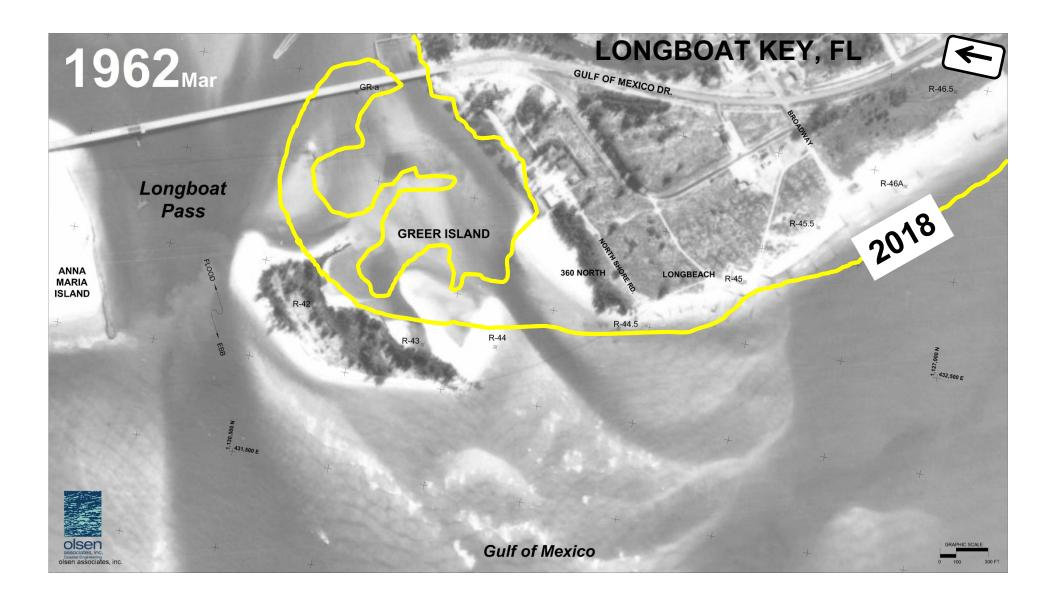
Krista J. Egan, P.E. Albert E. Browder, Ph.D., P.E.

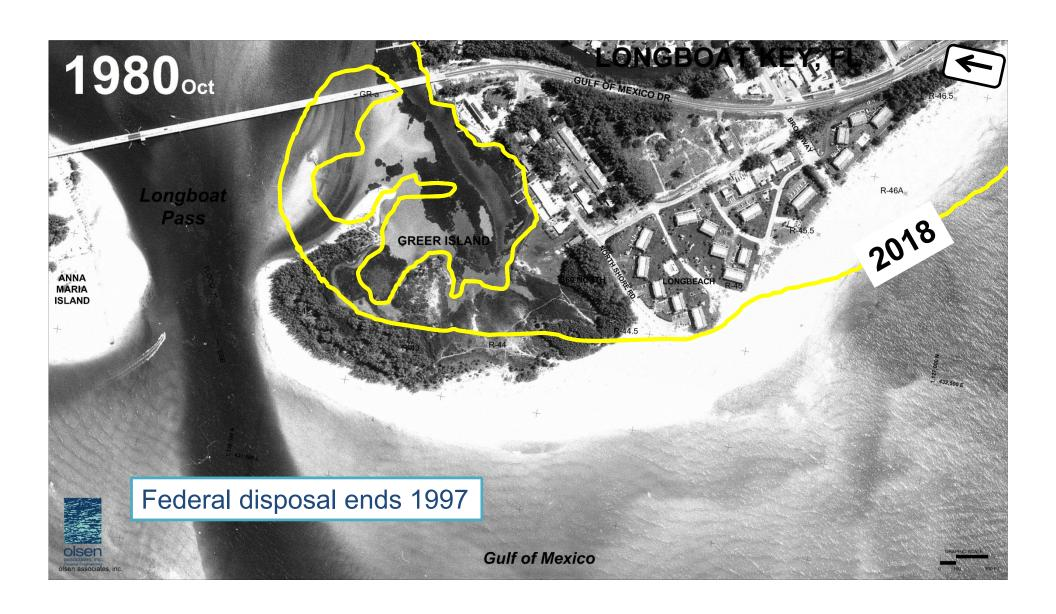






Location







## **Project Objectives**

- 1. Protect road
- 2. Storm protection for condo
- 3. Recreational amenity
- 4. Preserve natural resources



## **Options**

- Beach nourishment (sand fill)
  - High erosion rates
  - Sand availability and cost
- Structures (breakwaters & groins)



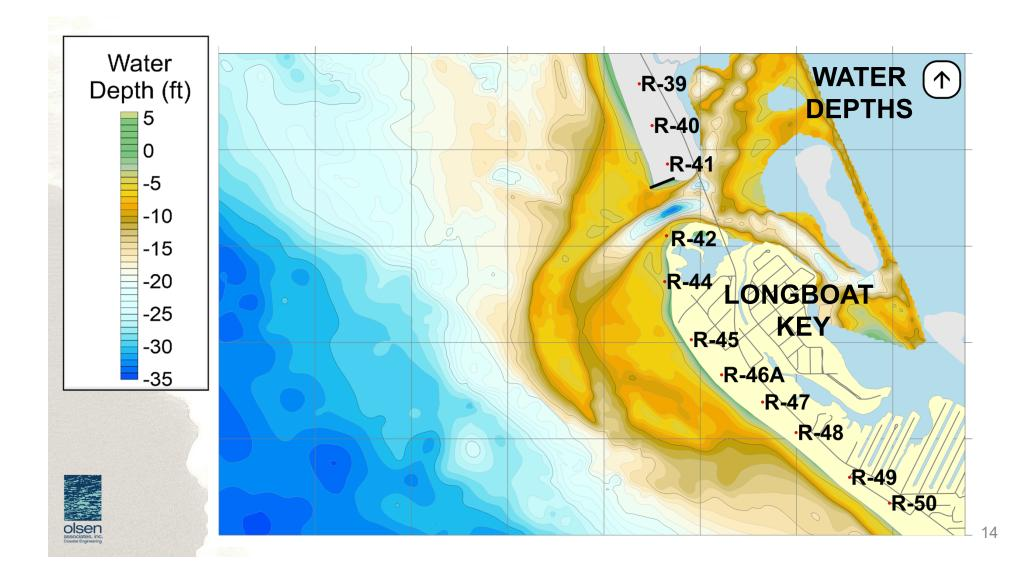


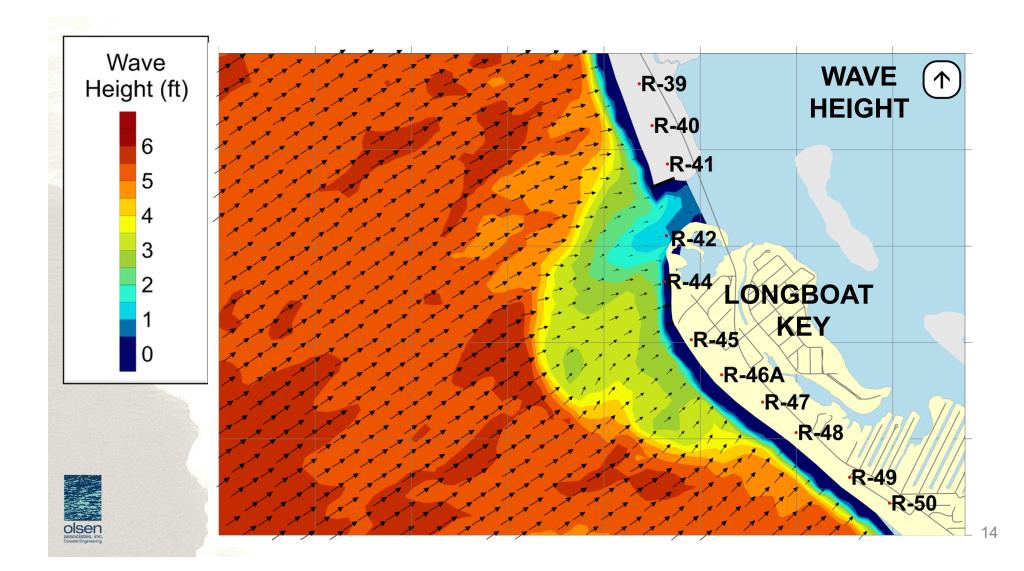


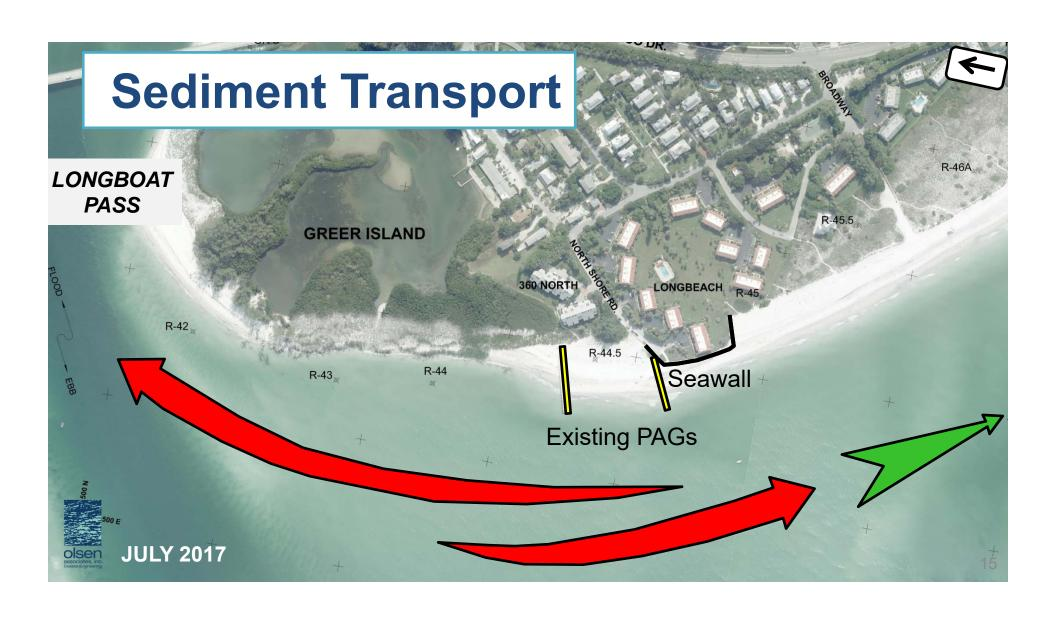








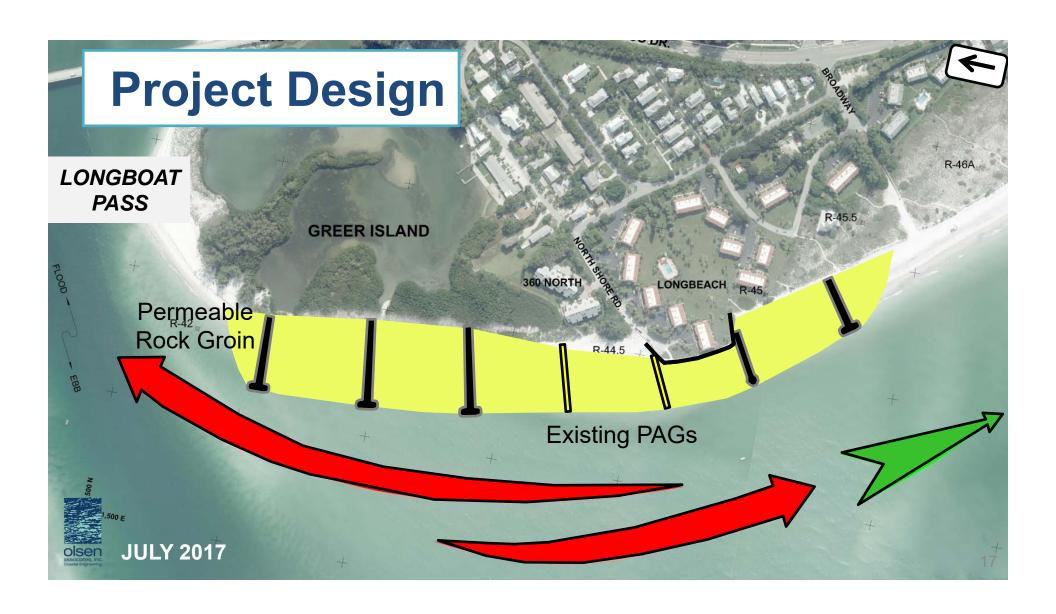




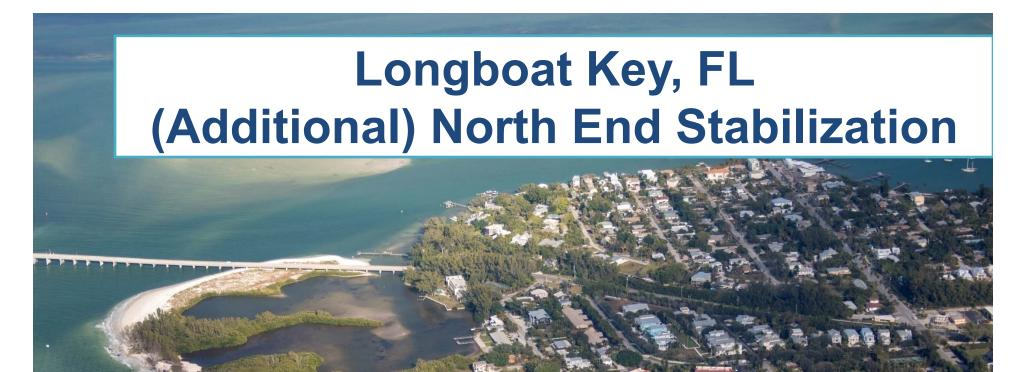
## **Modeling Takeaways**

- 1. No significant sand supply for the area of concern
- 2. Zone of transport reversal
  - Farther north than shown in prior studies
  - Consistent with field observations
- 3. Existing groins do not span the erosional zone











DEC 2018
Photos from the Air

Krista J. Egan, P.E. Albert E. Browder, Ph.D., P.E.