### Honeymoon Island Erosion Control Project Performance during 2016 Tropical Season

Presented by: Brett D. Moore, P.E., D.C.E. Humiston & Moore Engineers

> Florida Shore and Beach Preservation Association







### **Presentation Outline**

### Background

- History of Park Headland
- Previous Shoreline Response to Beach Fill & Storms

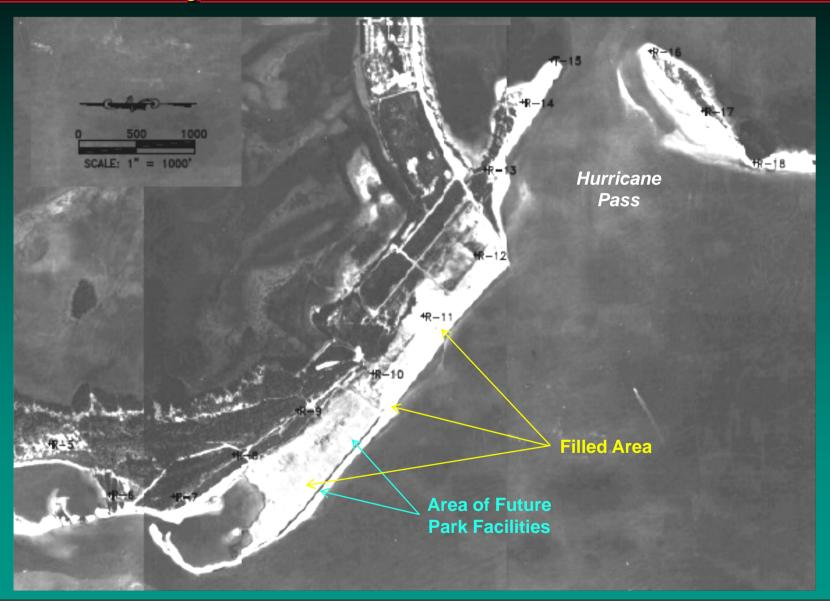
### Erosion Control Project

- Upland Protection
- Sustainable Beach
- Transition from Chronic Erosion to Natural System

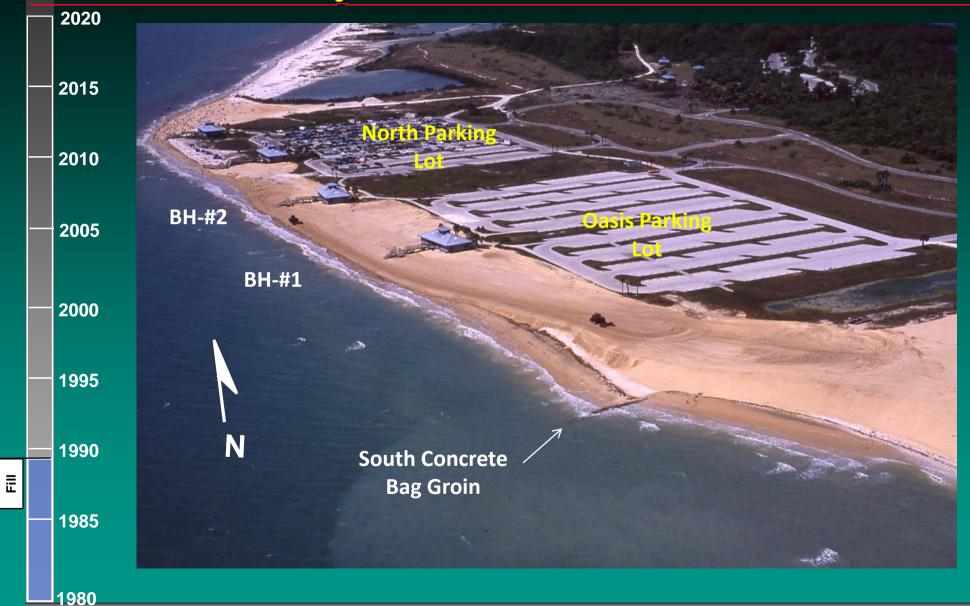


### **Location Map**

# **Honeymoon Island 1971 - Fill**











Little Bayou

<sup>symoon</sup> Island



2020

2010

2005

2000

1995

1990

1985

1980

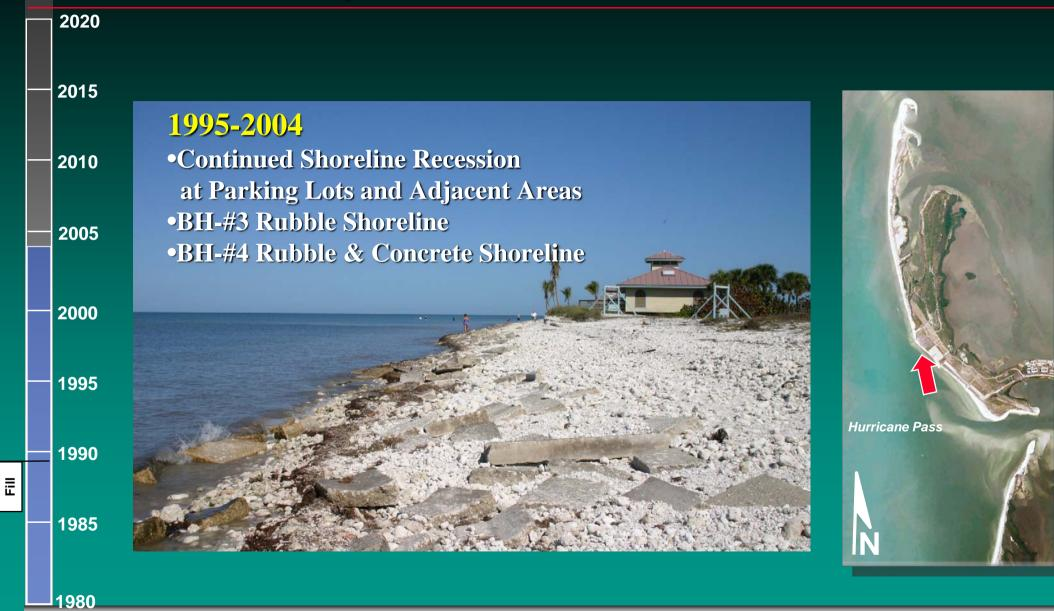
E



**BH-#4** 

Shoreline Recession at Parking Lots and South
BH-#1 Relocated
BH-#2 Relocated

BH-#3



Humiston & Moore Engineers



**1995-2004** •Parking Lots – Vulnerable •Mostly rubble beach.

Hurricane Pass

Humiston & Moore Engineers

Ē

1980

## **Honeymoon Island Phase I Project**

2015

2010

2005

2000

1995

1990

1985

1980

Ē

2020

• 150,000 CY placed between R-8 to R-10.5

- T-groin Constructed
- One T-groin, fill, monitor
- Construction from
   Aug. 2007 to Jan 2008



# Honeymoon Island 09-11-2007

Pipeline





Humiston & Moore Engineers

1980

# Honeymoon Island 09-11-2007

2015

Phase

Ē

2020

2010

2005

2000

1995

1990

1985

1980

#### 2004-2007

- Area seaward of north parking lot
- •Concrete cleaned up for 2007 fill

**Trellis** 

•Shoreline receded.

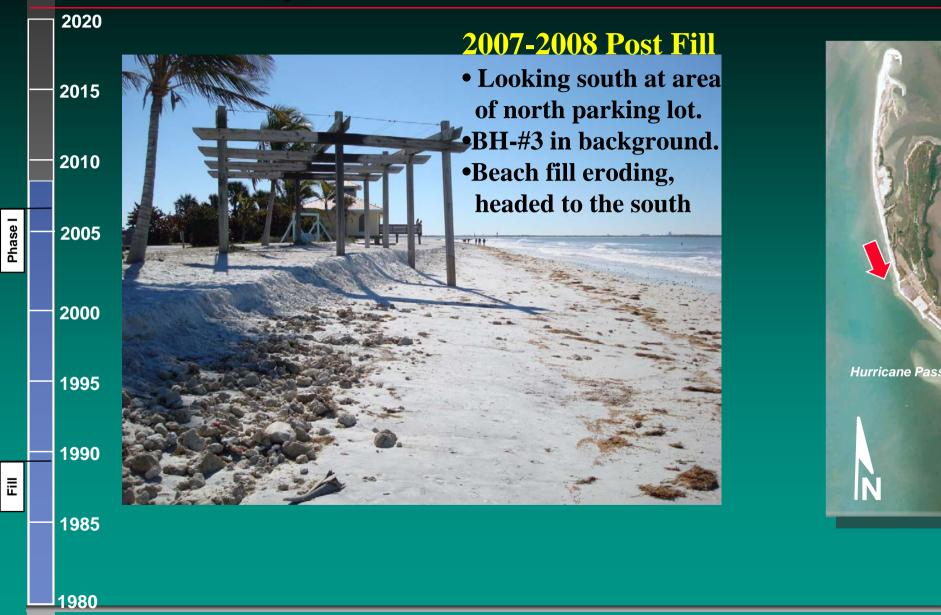
Hurricane Pass

Humiston & Moore Engineers

### **Honeymoon Island Phase I: Pre vs Post**




# Honeymoon Island 03-09-2008



Humiston & Moore Engineers

### Honeymoon Island 12-01-2009



Phase

Ē


1980

#### 2009 Post Fill

- Looking south at BH-#3 center of north parking lot just prior to relocation.
- •North Parking Lot sustaining damage.
- •Shoreline continues to recede.



## Honeymoon Island 03-02-2011




#### 2010 - 2011

- Looking south at north lot.
- •Temporary 1-ton sandbags.
- •Shoreline continues to recede.



## Honeymoon Island 07-01-2012



### **2011 – 2012 Post TS Debby**

- Looking south at north lot.
- •Temporary sandbags gone .
- •Shoreline continues to recede.

•Parking lot failing.



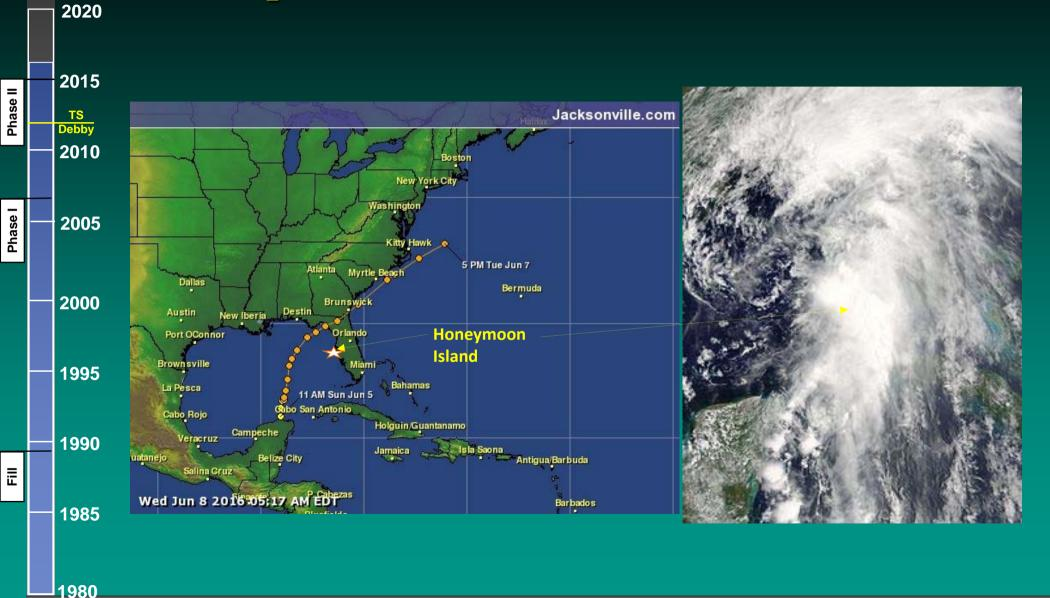
## Honeymoon Island 01-03-2014




### 2012 - 2014

- Continued Recession,
- Damage,
- No beach in north area.

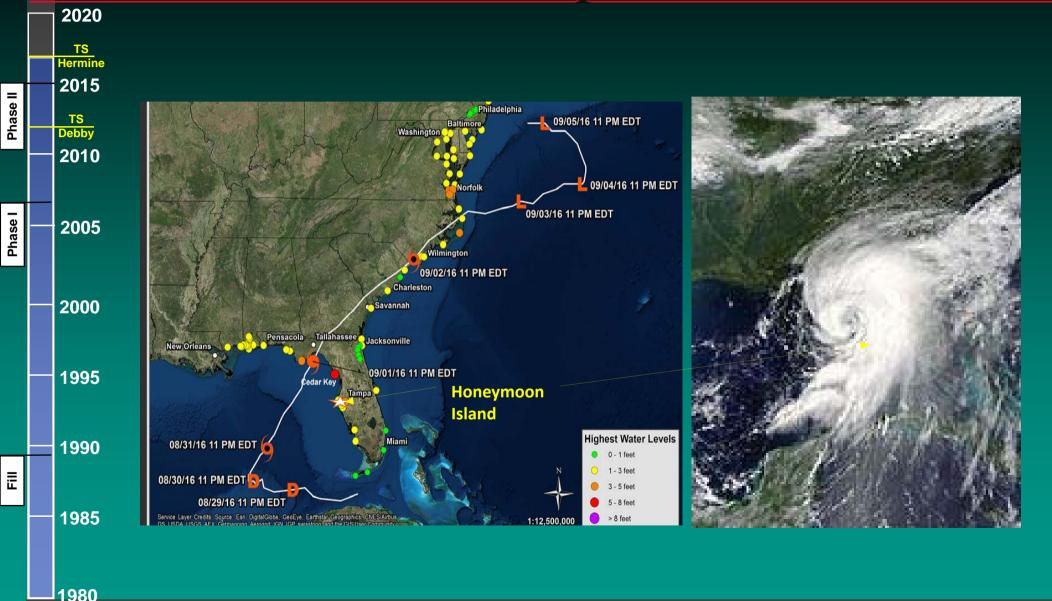
## **Tropical Storm Colin June 2016**



## **Honeymoon Island Pre & Post Colin**



## **Hurricane Hermine September 2016**



## **Honeymoon Island Post Hermine Erosion/ Recovery**

01-2017



08-2016



## **Honeymoon Island 1-21-2017**



### **Area of Dune Construction**

## **Closing Remarks**

9-04-2016

1-07-2016

 ✓ Upland Protection
 ✓ Establish Active Beach
 ✓ Enhanced Beach Recovery Along Headland