
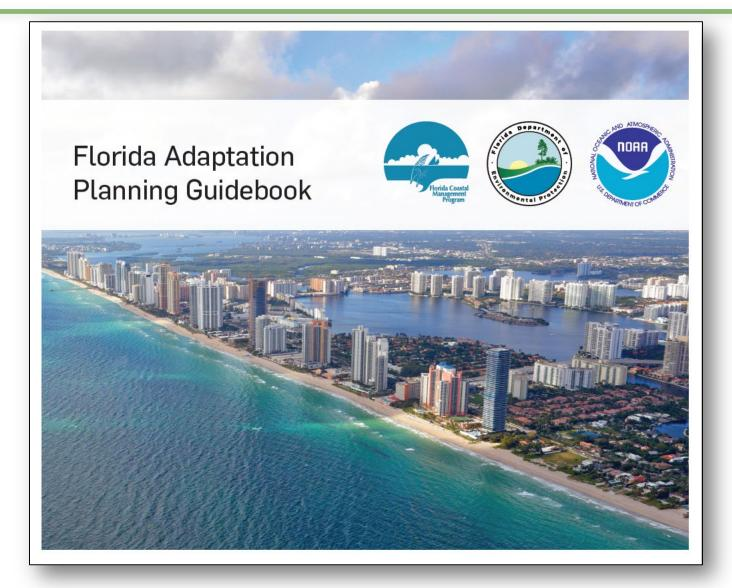


# TAYLOR ENGINEERING, INC.

Sea Level Rise
Adaptation:
Where to Start?



## **Planning Guidance**



Source: floridadep.gov/ResilientCoastlines

### **Adaptation Planning Process**

#### CONTEXT

- Assemble a steering committee
- Set guiding principles and motivations
- Establish planning area and describe geographic context
- Define public outreach approach and opportunities for community participation

#### **VULNERABILITY ASSESSMENT**

- Conduct an exposure analysis
- Conduct a sensitivity analysis
- Assign focus areas

#### **ADAPTATION STRATEGIES**

- Assess adaptive capacities
- Prioritize adaptation needs
- Identify adaptation strategies
- Integrate into existing plans

#### **IMPLEMENTATION STRATEGIES**

- Assess implementation capabilities
- · Create a schedule of activities, actions, and actors
- Monitor and evaluate

Source: Florida Adaptation Planning Guidebook

#### **Start with WHY**

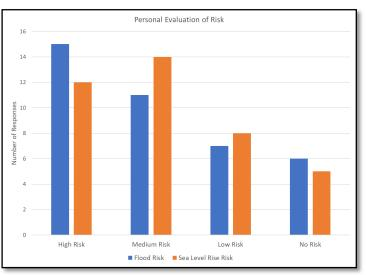
- What is the motivation?
- Who is the lead person or department?
- When should this be completed by?
- Where to focus the effort?
- How to involve the community?

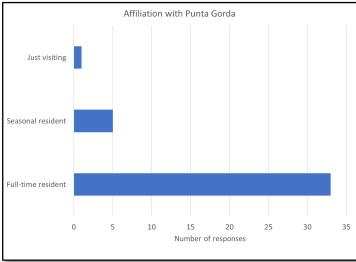


## **Public Input / Outreach**

### Online Flood Risk Survey







## **Public Input / Outreach**

### Online Resilience Survey



**1** = 2

85%

**Should Northeast** 

**Regional Climate** 

Florida have a

Compact?

### **Adaptation Planning Process**



Source: Florida Adaptation Planning Guidebook

### **Assessing Vulnerabilities**

Three components of a vulnerability assessment:

- Exposure
- Sensitivity
- Adaptive Capacity



## **Defining Vulnerability**

#### **Exposure**


- How much of the asset is in contact with the stressor
- How long is it in contact with the stressor

#### Sensitivity

- Degree of impact if in contact with stressor
- Level of existing stress or pressure

### Adaptive **Capacity**

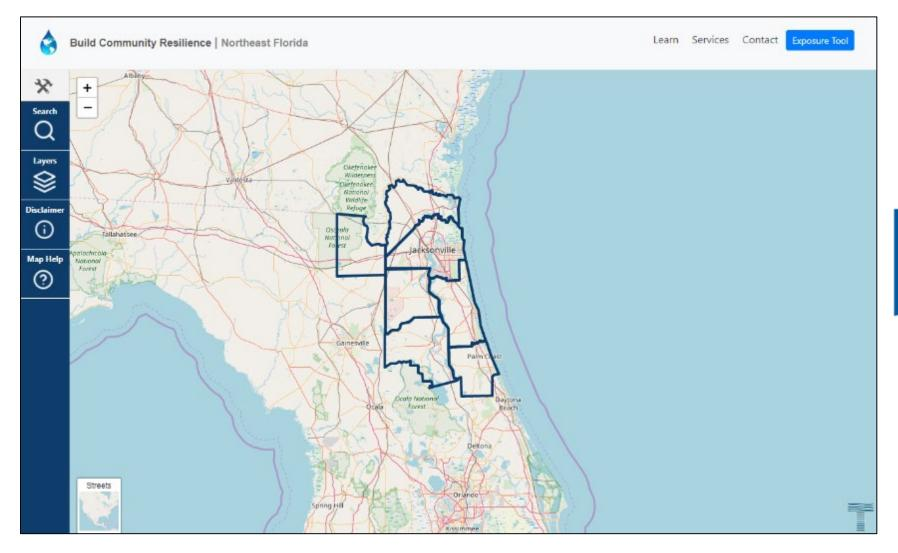
- Ability of the asset to adjust, repair, or respond to stressor



(Source: National Oceanic and Atmospheric Administration)

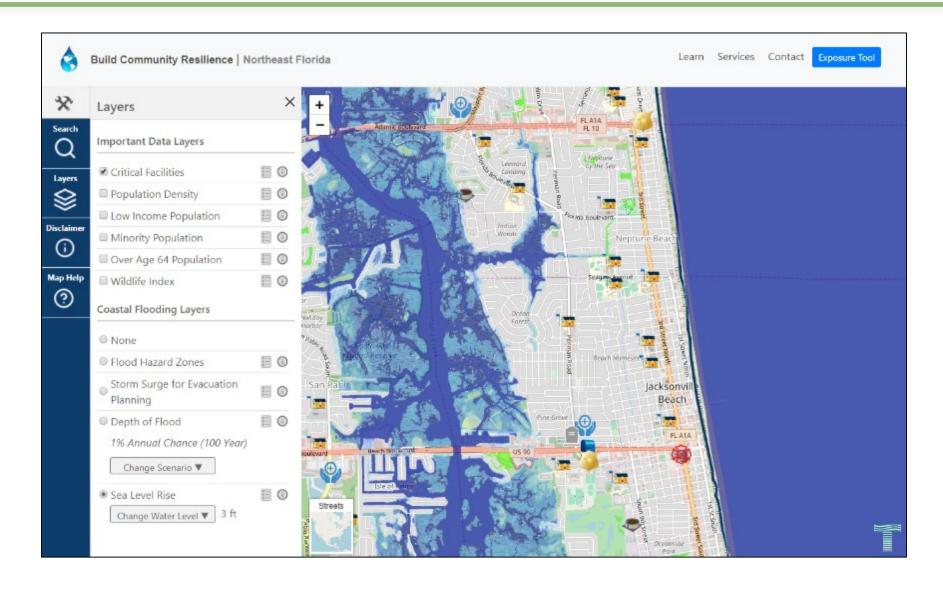
### **Public Outreach / Education**

### Regional Resilience Exposure Tool (R2ET)

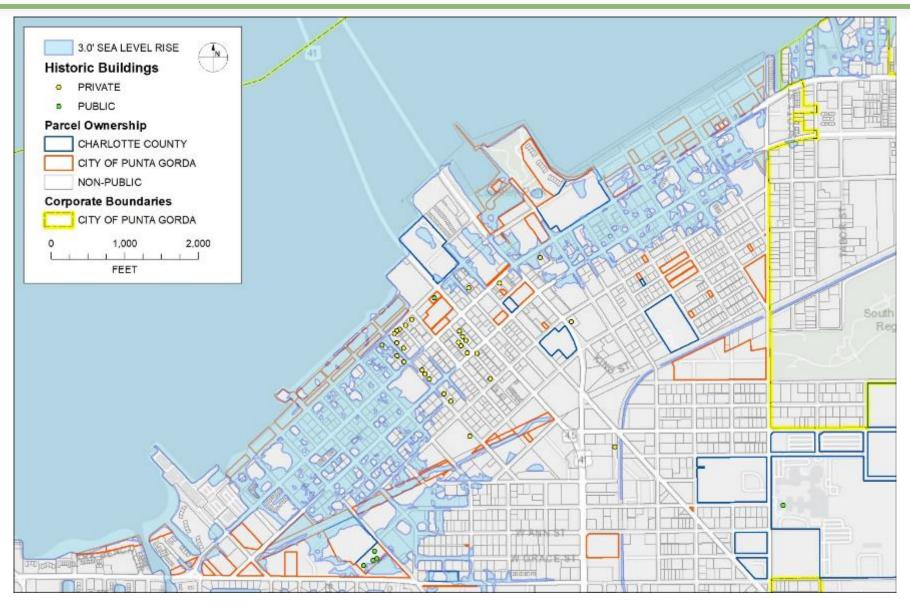




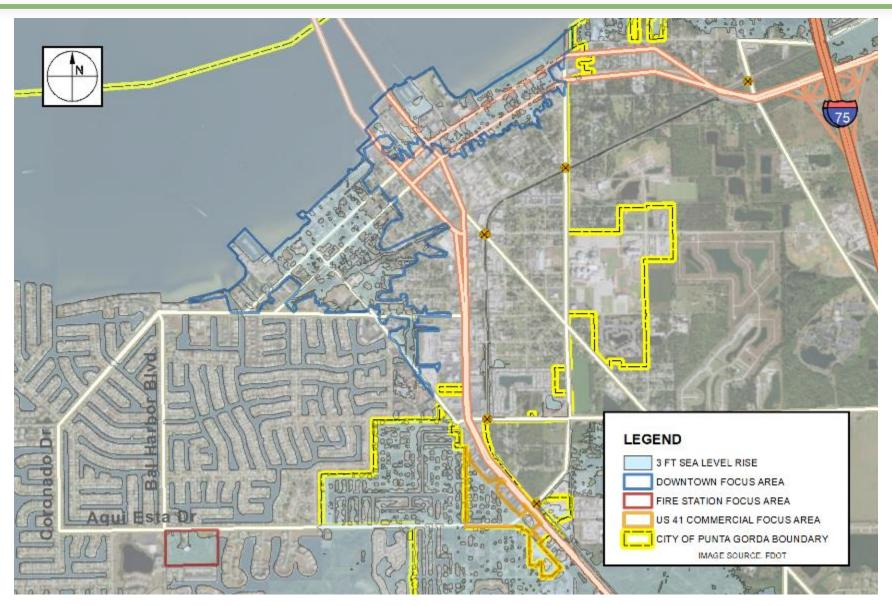
### Regional Resilience Exposure Tool (R2ET)



### **Exposure Analysis & Sensitivity Analysis**



## **Assigning Focus Areas**



### **Adaptation Planning Process**



Source: Florida Adaptation Planning Guidebook

### **Adaptation Strategies**

- Protection
- Accommodation
- Managed Retreat
- Avoidance










## **Adaptation Planning Tools**

- Regulatory and Planning
  - Local Mitigation Strategy
  - Local Comprehensive Plan
  - Adaptation Action Areas
- Infrastructure Upgrades
  - > Capital Improvements Plan
  - > Stormwater Management Plan
  - ➤ Historic Preservation Plan



### **Adaptation Planning Process**

#### CONTEXT Assemble a steering committee **VULNERABILITY ASSESSMENT** Set guiding principles and motivations Conduct an exposure analysis Establish planning area and describe Conduct a sensitivity analysis geographic context Assign focus areas ■ Define public outreach approach and opportunities for community participation **ADAPTATION STRATEGIES IMPLEMENTATION STRATEGIES** Assess adaptive capacities Prioritize adaptation needs Assess implementation capabilities Identify adaptation strategies · Create a schedule of activities, actions, Integrate into existing plans and actors

Source: Florida Adaptation Planning Guidebook

Monitor and evaluate

### **Implementation Challenges**

- Stakeholder Support
  - > Need someone to carry the banner!
  - > Passion, motivation, momentum
- Funding
  - > FDEP Resilience Planning Grants
  - > NOAA Resilience Grants
  - > NFWF Coastal Resilience Funds
  - > RESTORE Act
  - > FEMA
    - Pre-Disaster Mitigation
    - Flood Mitigation Assistance
    - Hurricane Mitigation



### **Summary**

- There is a process.
- Resources exist.
- Professionals are available to help.
- It's time to talk about adaptation!



### **Acknowledgements**

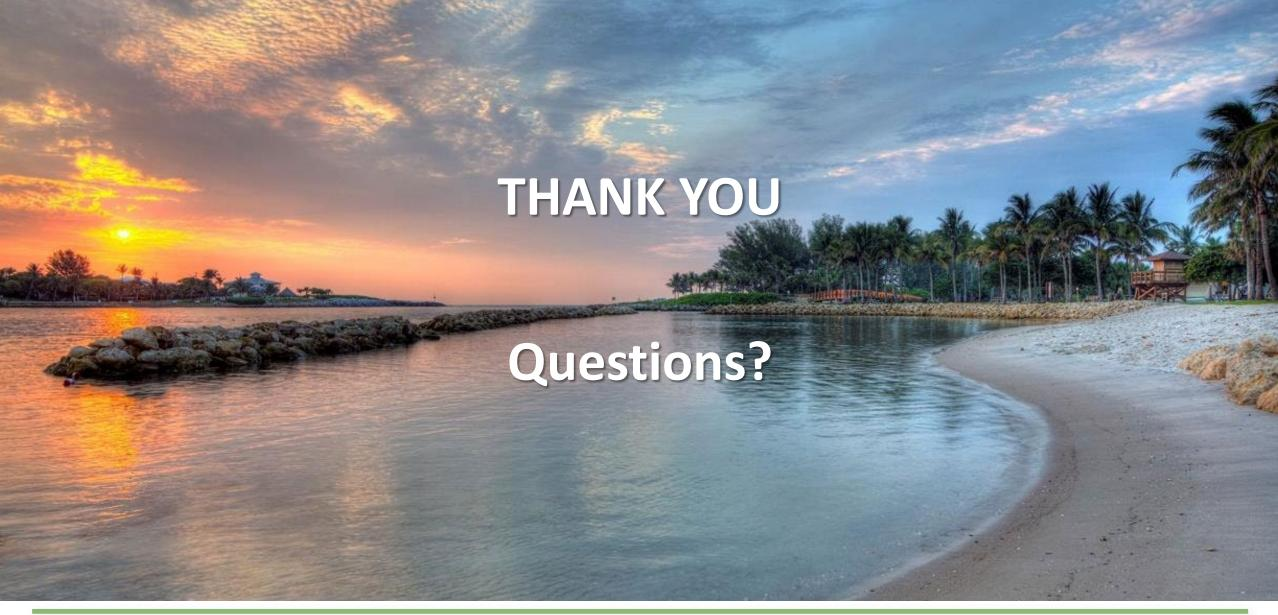




### NORTHEAST FLORIDA **REGIONAL COUNCIL**









aschedel@taylorengineering.com