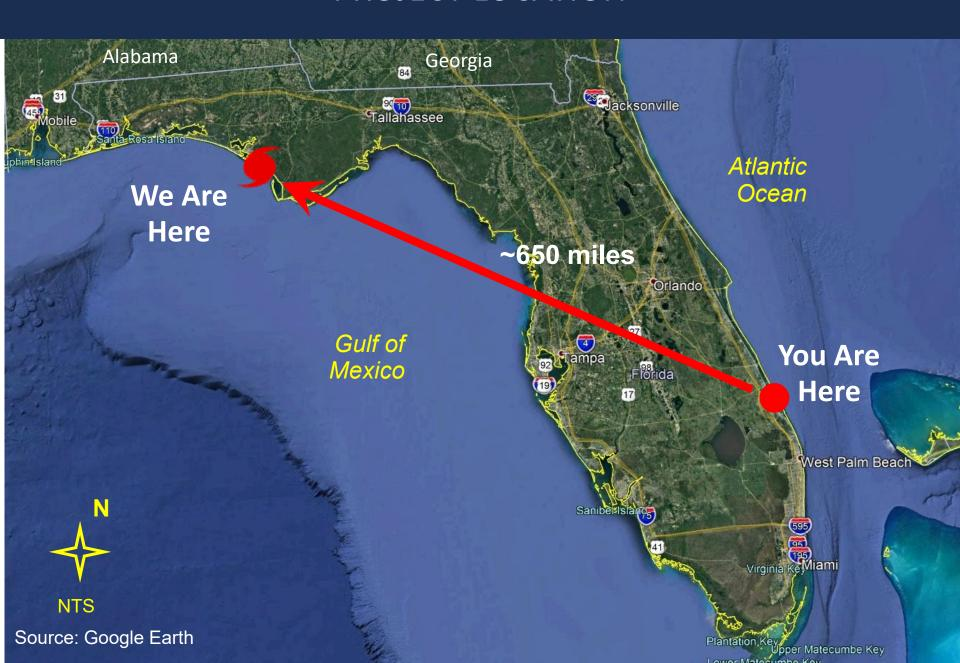


Michael Dombrowski, P.E. MRD Associates, Inc. - Destin, Florida

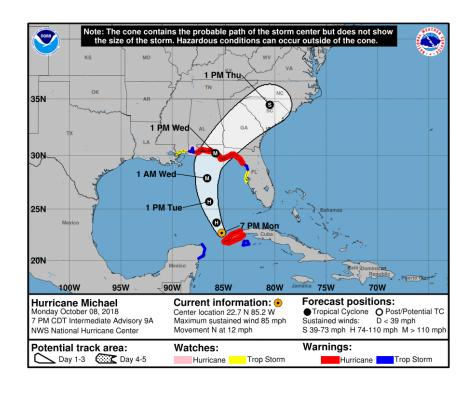


2019 FSBPA 62nd Annual Conference September 18, 2019

PROJECT LOCATION



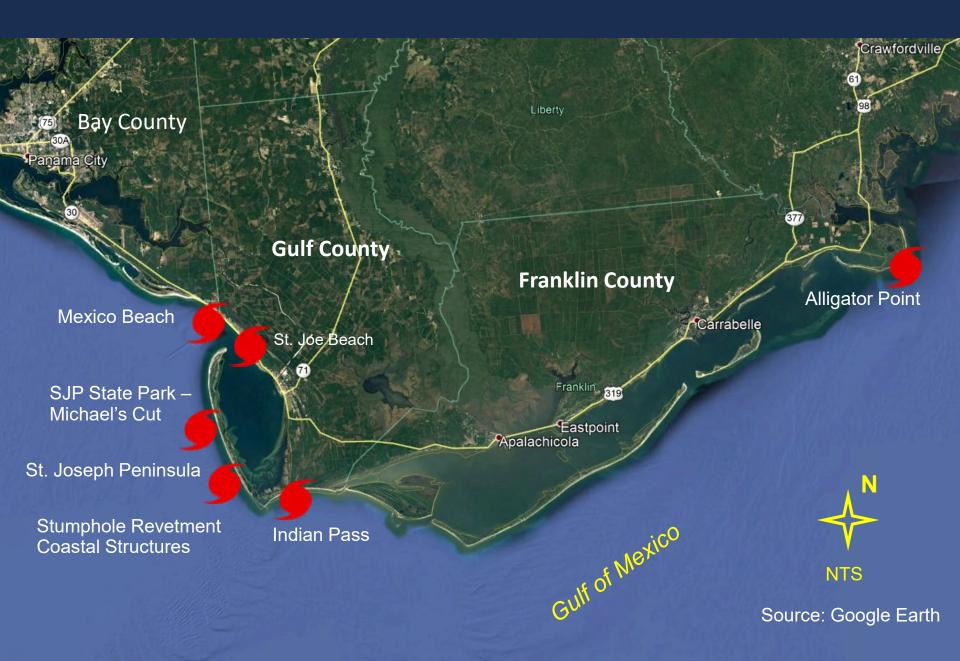
INTRODUCTION – HELLO MICHAEL!



- October 10, 2018.
- Strongest hurricane to make landfall in the Florida Panhandle.
- Landfall between Mexico Beach and Tyndall AFB.
- Category 5 Storm.
- Peak winds at 160 mph.
- Peak storm surge between 9 and 14 feet.



THE "UNFORGETTABLE" COAST

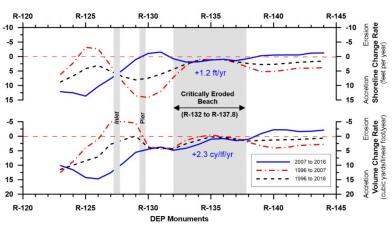


CITY OF MEXICO BEACH, FLORIDA



CITY OF MEXICO BEACH - INLET SAND BYPASSING











- Pre-Hurricane Michael.
- Truck-haul project 2019.
- Upland disposal –
 "Critically Eroded Shoreline".
- Modification of JCP and USACE Permit and USFWS B.O. to allow for sand bypassing.

Then, this happened...



CITY OF MEXICO BEACH – POST HURRICANE MICHAEL











CITY OF MEXICO BEACH - FEMA BERMS

- Authorized March 14, 2019
- Permitting Sand bypassing
- FEMA Project Worksheet Justification
 - Category B Beach Berm
 - · R-127.5 to R-144: 16,000-iee
 - 97,000 cubic yards
 - 155,320 sea oats
 - 12,400 feet sand fencing
 - Construction started May 2019
 - Final completion September 2019
 - Total Cost: \$5.2N









CITY OF MEXICO BEACH - BEACH RESTORATION











- Authorized January 2, 2019
- Bay County TDC Local Sponsor
- Beach and Dune Restoration
- R-127.5 to R-144, 3.1-miles
- Preliminary Design
- Geotechnical Investigation (APTIM)
- Design and Permitting
- 550,000 cubic yards
- Total Cost: \$9.2M
- Construction in 2021



GULF COUNTY, FLORIDA






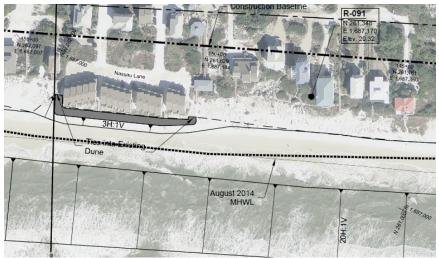
- St. Joseph Peninsula Beach Restoration
- **FEMA Berms**
- Michael's Cut
 - Existing Projects
 Post-Storm Projects



Source: Google Earth

ST. JOSEPH PENINSULA - BEACH NOURISHMENT








- Pre-Hurricane Michael.
- Pipeline and equipment mobilized to the site.
- Glenn Edwards was in route.

Then, this happened...



ST. JOSEPH PENINSULA – POST HURRICANE MICHAEL



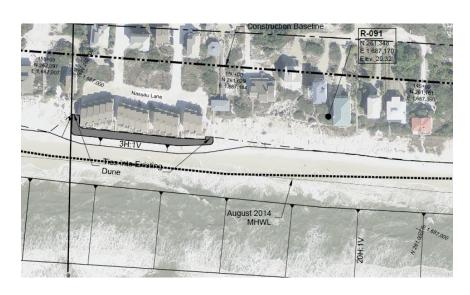









ST. JOSEPH PENINSULA - BEACH NOURISHMENT







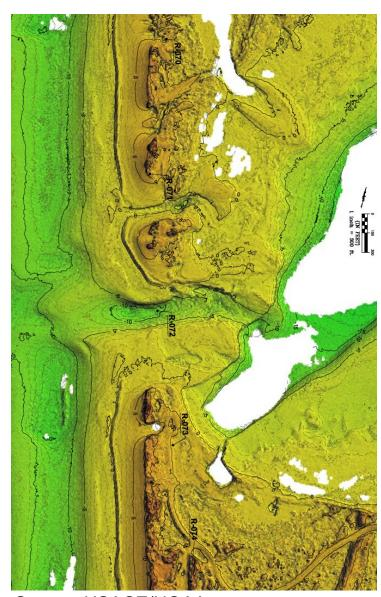
- Post-Hurricane Michael.
- Delayed by 1-year.
- Modify the construction template.
- Re-mobilize the Glenn Edwards and team.
- Commence this Monday!
- Interest payments on the MSTU – \$ from RESTORE.



ST. JOSEPH PENINSULA STATE PARK – MICHAEL'S CUT







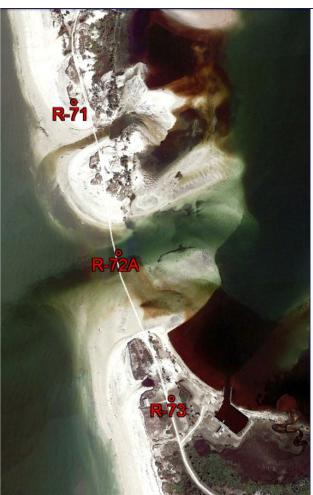


Source: USACE/NOAA

ST. JOSEPH PENINSULA STATE PARK – MICHAEL'S CUT

10/20/15 04/27/19 08/01/19







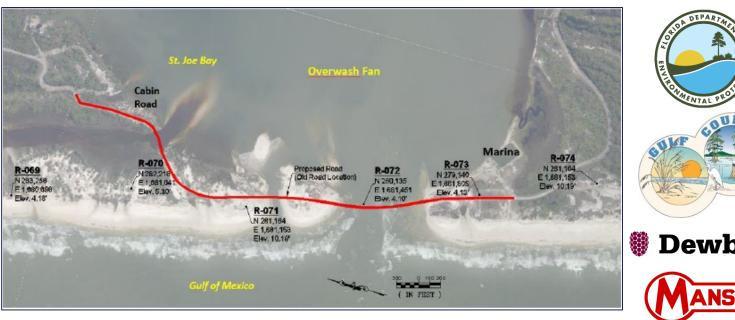
Source: MRD

Source: Google Earth

Source: Google Earth



ST. JOSEPH PENINSULA STATE PARK – MICHAEL'S CUT





- Authorized April 11, 2019.
- Design, permits, construction documents.
- Closure of the breach and restore the beach and dune system under the County's beach fill project contract with Manson Marine Construction – October 2019.
- Rebuild the access road, utilities and culverts November 2019.
- Total Cost: \$4.3M



GULF COUNTY - FEMA BERMS

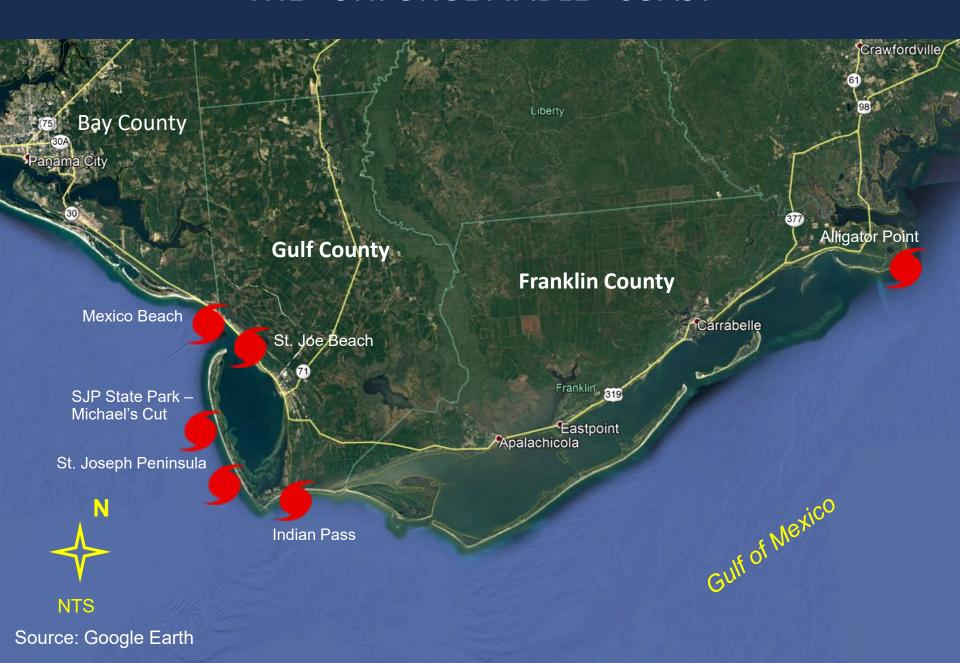




- Authorized March 2019
- FEMA Project Worksheet Justification
- Category B- Beach Berm
- 52,655-feet
- 305,358 cubic yards
- Total Cost: \$16M
- Design and Permitting
- Construction in 2020



THE "UNFORGETTABLE" COAST



ALLIGATOR POINT – POST HURRICANE (VARYING)



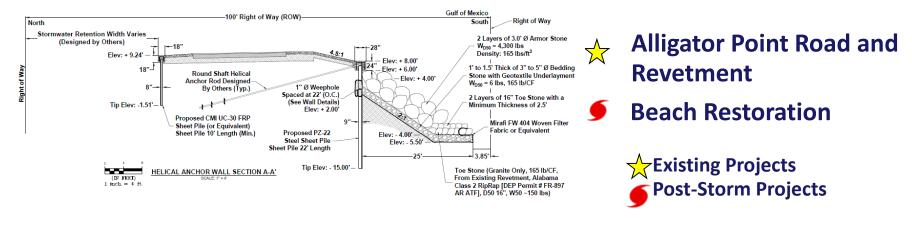


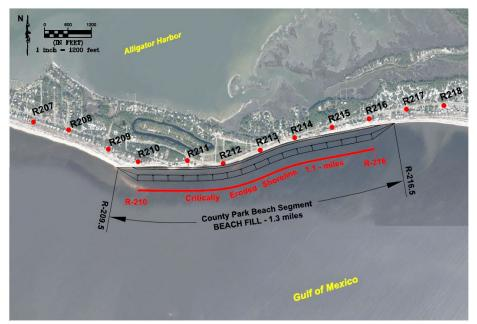






FRANKLIN COUNTY, FLORIDA

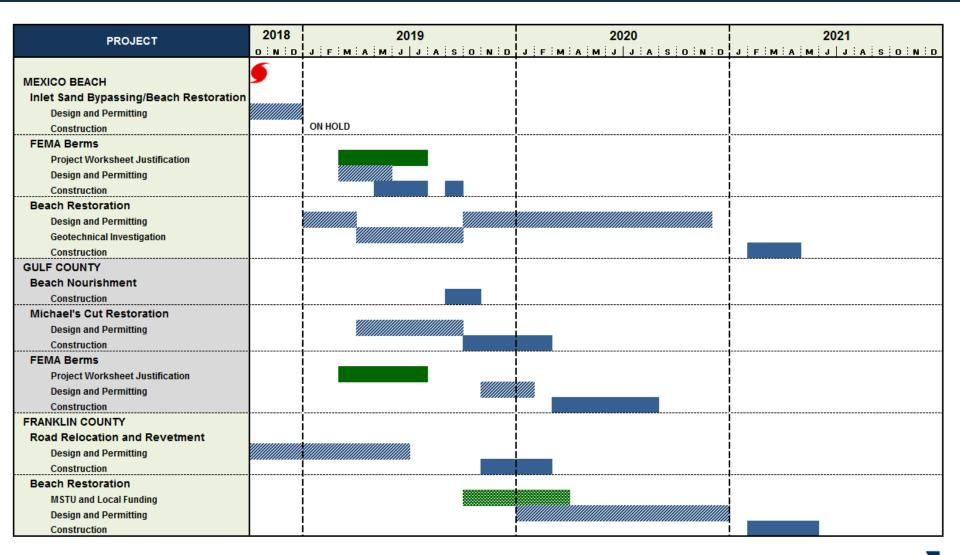




- 1.1-mile Beach and Dune
- Total Cost: \$10+M
- MSTU and Local Funding
- Design and Permitting
- Construction in 2021



PROJECT TIMELINES





THANK YOU!

