PANAMA CITY BEACHES SHORE PROTECTION PROJECT

HURRICANE MICHAEL, A STORM NOT TO BE FORGOTTEN

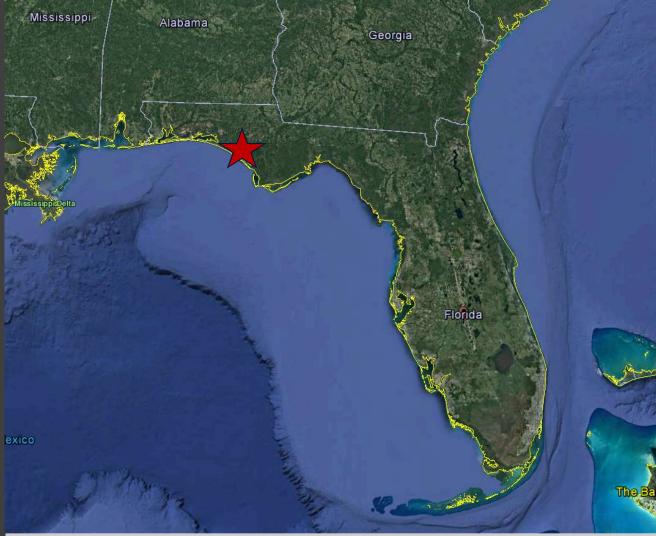
Tara Brenner, PG, PE, APTIM





PANAMA CITY BEACHES SHORE PROTECTION PROJECT

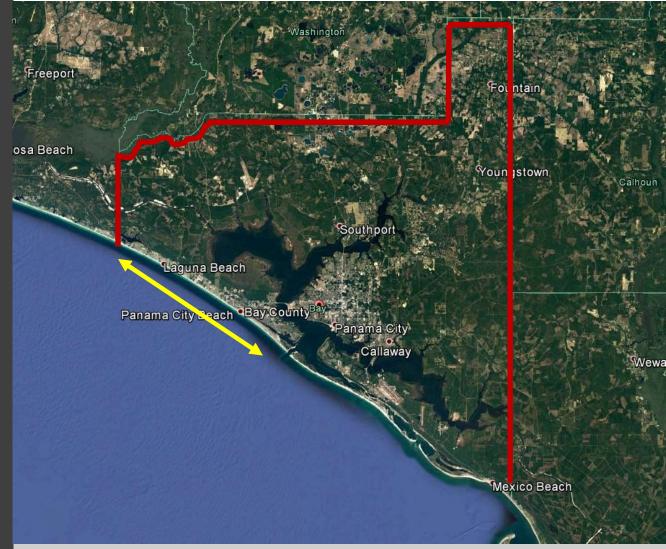
- Federally Authorized 1996
- Carillon Beach/Pinnacle Port added in 2011
- 18.5 mile project area





PANAMA CITY BEACHES SHORE PROTECTION PROJECT

- Federally Authorized 1996
- Carillon Beach/Pinnacle Port added in 2011
- 18.5 mile project area

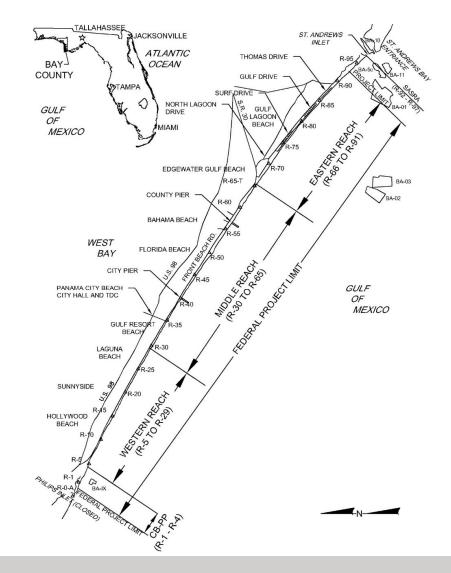




PANAMA CITY BEACHES SHORE PROTECTION PROJECT

- 4 Reaches
- 30 to 50 ft. design beach width
- 7 ft. NGVD berm





PROJECT HISTORY

		1 7株元		-	
	Construction Period	Construction Lead	Volume	Miles Renourished	Project Cost
	1998-1999	Local with Federal Reimbursement	9.8 mcy	18.5 miles	\$26 million
	2005-2006	USACE	3.3 mcy	17.5 miles	\$23.5 million
3	2011 "Repair" east and west ends and CB/PP	USACE	1.3 mcy	7.5 miles	\$15.7 million
	2017 "Interim" 4 hot spots	Local	840,000 cy	4.0 miles	\$14.5 million

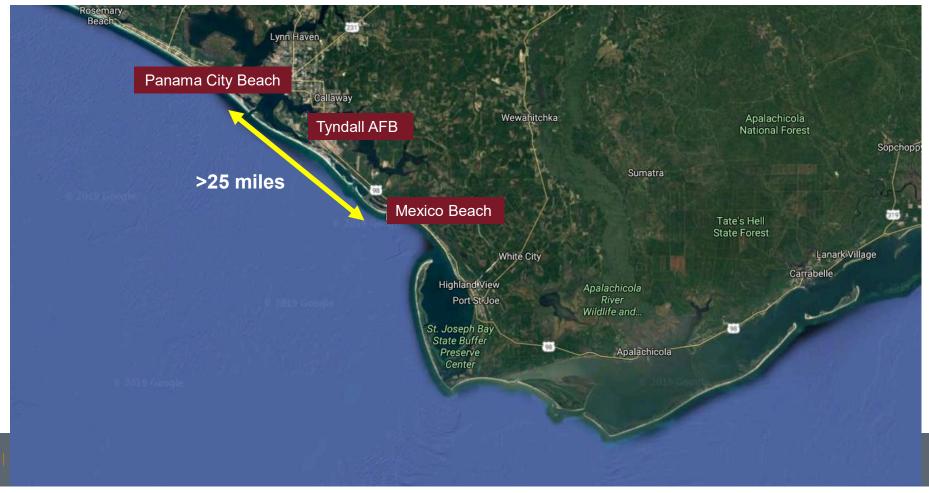


HURRICANE MICHAEL





DIFFERENT SIDES OF THE STORM





PANAMA CITY BEACH - CITY PIER



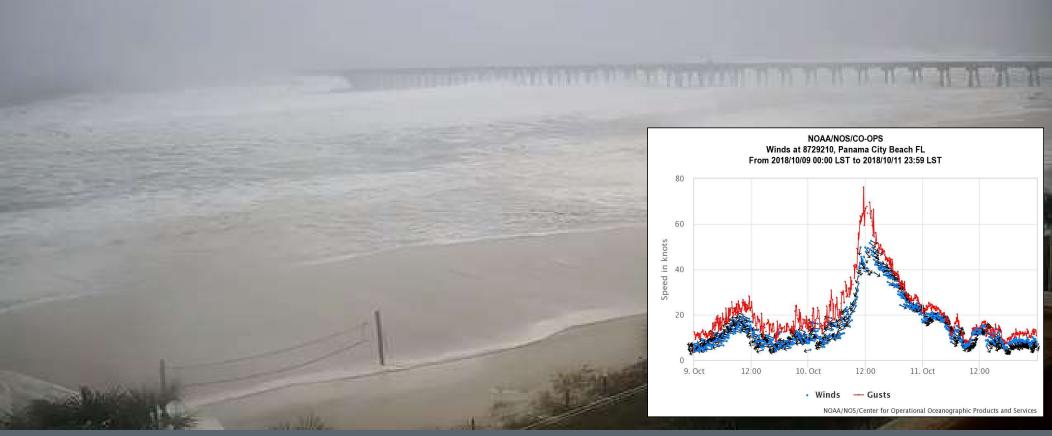


MEASURED WATER LEVELS






MEASURED WINDS & GUSTS





HISTORIC STORM IMPACTS







HURRICANE IVAN – 2004 CAT 3



HURRICANE MICHAEL - INLAND







HURRICANE MICHAEL - COASTAL







HURRICANE MICHAEL - COASTAL

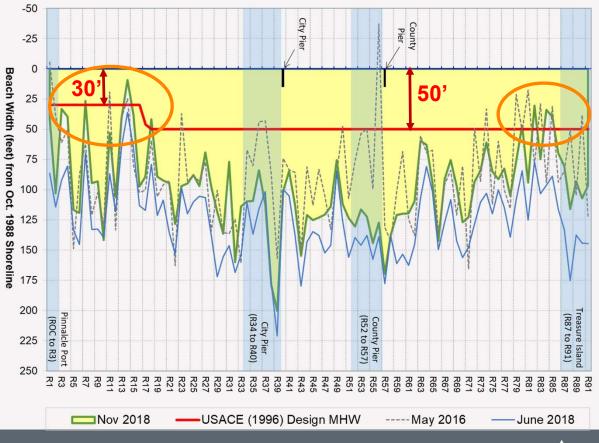






STORM IMPACTS

















REPAIR PROJECT COORDINATION & SITE VISIT 9-6-19

"Wide beaches and high dunes" help reduce storm damages.

- Qualitative








"Wide beaches and high dunes" help reduce storm damages.

- Qualitative

COASTAL RESILIENCE INDEX QUANTITATIVE PILOT STUDY FOR USACE ERDC

Coastal Resilience Index (CRI) calculations consider three parts of contribution

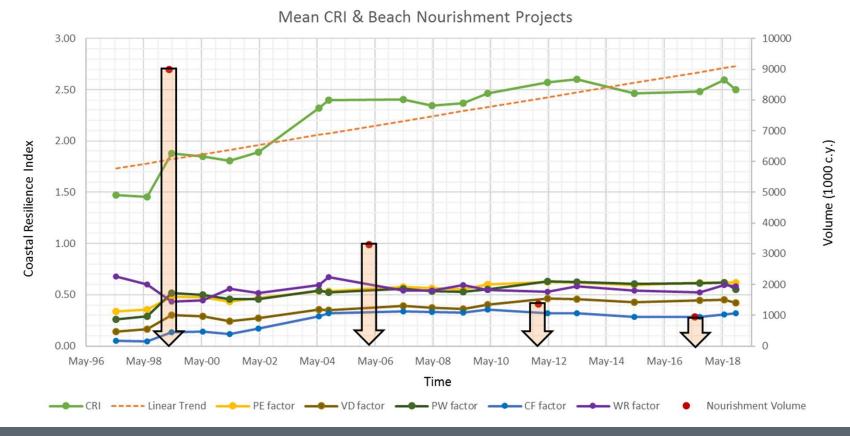
- ► Beach and dune system
- Storm surge
- Waves





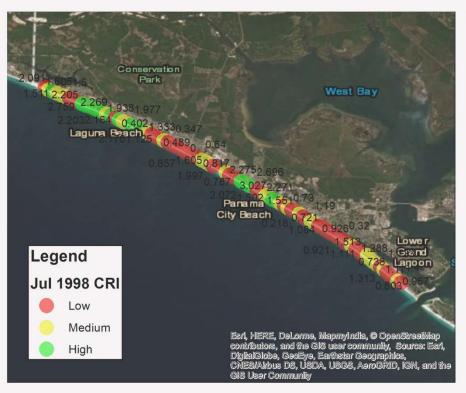
PANAMA CITY BEACH

MEAN CRI



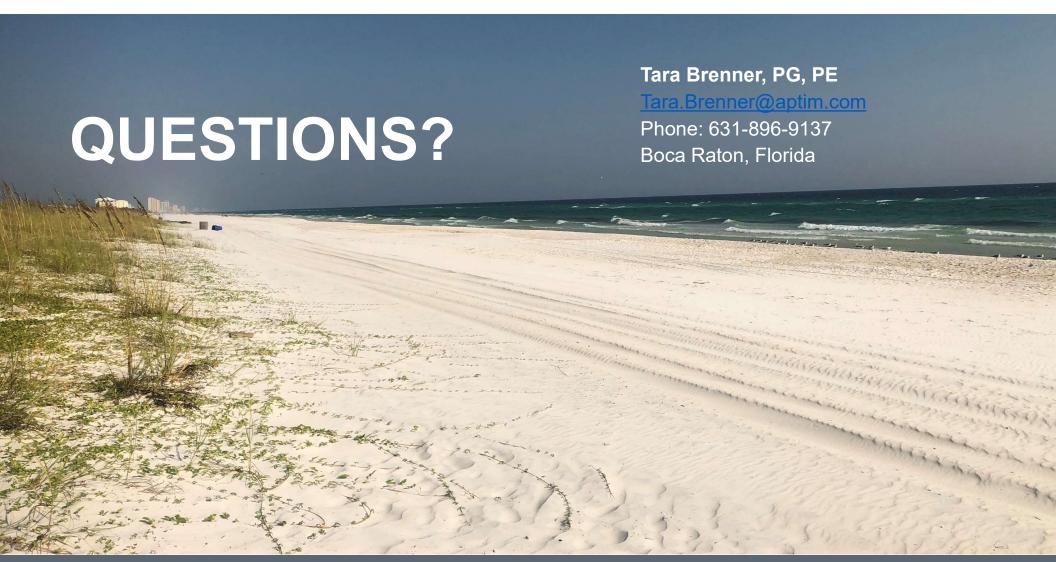


PANAMA CITY BEACH MEAN CRI













Expect the Extraordinary.